INITIAL RECEIPT

United States Department of the Interior Bureau of Land Management

DIV OF LANDS, MINRLS & ENERGY ONE N CENTRAL AVE PHOENIX, AZ 85004 -4427 Phone: 602-417-9200

	Receipt
No:	4726635

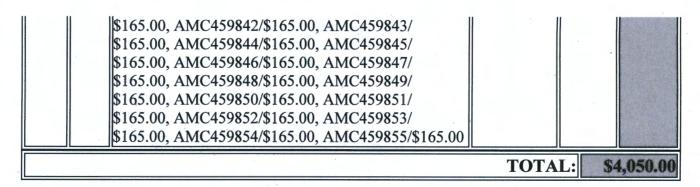
Transaction #: 4852101

Date of Transaction: 04/20/2020

CUSTOMER:

CACTUS 110 LLC 850 W ELLIOT RD STE 106 TEMPE,AZ 85284-1206 US

LINE #	QTY	DESCRIPTION	REMARKS	UNIT PRICE	TOTAL
1	18.00	LOCATABLE MINERALS / MINING CLAIMS-NEW,UNADJUD, ONE OR MORE AUTH NOS / NEW MINING CLAIM PROCESSING FEE CASES: AMC459838/\$20.00, AMC459839/\$20.00, AMC459840/\$20.00, AMC459841/\$20.00, AMC459842/\$20.00, AMC459843/\$20.00, AMC459844/\$20.00, AMC459845/\$20.00, AMC459846/\$20.00, AMC459847/\$20.00, AMC459848/\$20.00, AMC459849/\$20.00, AMC459848/\$20.00, AMC459851/\$20.00, AMC459852/\$20.00, AMC459853/\$20.00, AMC459854/\$20.00, AMC459854/\$20.00, AMC459854/\$20.00, AMC459855/\$20.00		- n/a -	360.00
2	18.00	LOCATABLE MINERALS / MINING CLAIMS-NEW, UNADJUD, ONE OR MORE AUTH NOS / NEW MINING CLAIMS LOCATION FEE CASES: AMC459838/\$40.00, AMC459839/\$40.00, AMC459840/\$40.00, AMC459841/\$40.00, AMC459842/\$40.00, AMC459843/\$40.00, AMC459844/\$40.00, AMC459845/\$40.00, AMC459846/\$40.00, AMC459847/\$40.00, AMC459848/\$40.00, AMC459849/\$40.00, AMC459850/\$40.00, AMC459851/\$40.00, AMC459852/\$40.00, AMC459853/\$40.00, AMC459854/\$40.00, AMC459854/\$40.00, AMC459854/\$40.00, AMC459855/\$40.00		- n/a -	720.00
3		\$165.00 AMC/4508/10/\$165.00 AMC/4508/11/	APR 3 0 20		2970.00



		PAYMENT INFORMATION	ON	
1	AMOUNT:	4050.00	POSTMARKED:	N/A
	TYPE:	CHECK	RECEIVED:	04/17/2020
	CHECK NO:	1022		
		ELIM MINING USA INC 1545 INDUSTRIAL WAY SPARKS NV 89431 US		

RE	MARKS		
	* *	*	

This receipt was generated by the automated BLM Collections and Billing System and is a paper representation of a portion of the official electronic record contained therein.

CORRESPONDENCE

TRANSFERS

MAINTENANCE FEES WAIVERS POL/NOI

erial Number	Lead Serial Number	Mer Twn Rng Sec	Quad	Claim Name	Claimant Name	Case Type	Status	Loc Date	Last Assmt Y
MC459838	AMC459838	14 0050S 0050E 034	NW	S1	CACTUS 110 LLC	LODE	ACTIVE	01/17/2020	2020
MC459839	AMC459838	14 0050S 0050E 027	SW	52	CACTUS 110 LLC	LODE	ACTIVE	01/17/2020	2020
MC459840	AMC459838	14 0050S 0050E 033	NE	53	CACTUS 110 LLC	LODE	ACTIVE	01/17/2020	2020
MC459841	AMC459838	14 0050S 0050E 028	SE	54	CACTUS 110 LLC	LODE	ACTIVE	01/17/2020	2020
MC459842	AMC459838	14 0050S 0050E 033	NE	\$5	CACTUS 110 LLC	LODE	ACTIVE	01/17/2020	2020
MC459843	AMC459838	14 0050S 0050E 033	NE	S6	CACTUS 110 LLC	LODE	ACTIVE	01/17/2020	2020
MC459844	AMC459838	14 0050S 0050E 033	NE	S 7	CACTUS 110 LLC	LODE	ACTIVE	01/17/2020	2020
MC459845	AMC459838	14 0050S 0050E 028	SE	58	CACTUS 110 LLC	LODE	ACTIVE	01/17/2020	2020
MC459846	AMC459838	14 0050S 0050E 033	NE,NW	59	CACTUS 110 LLC	LODE	ACTIVE	01/17/2020	2020
MC459847	AMC459838	14 0050\$ 0050E 028	SW,SE	S10	CACTUS 110 LLC	LODE	ACTIVE	01/17/2020	2020
MC459848	AMC459838	14 0050\$ 0050E 033	NW	S11	CACTUS 110 LLC	LODE	ACTIVE	01/17/2020	2020
MC459849	AMC459838	14 0050\$ 0050E 028	SW	S12	CACTUS 110LLC	LODE	ACTIVE	01/17/2020	2020
AMC459850	AMC459838	14 0050\$ 0050E 033	NW	S13	CACTUS 110LLC	LODE	ACTIVE	01/17/2020	2020
AMC459851	AMC459838	14 0050\$ 0050E 028	sw	S14	CACTUS 110LLC	LODE	ACTIVE	01/17/2020	2020
AMC459852	AMC459838	14 0050S 0050E 033	NW	\$15	CACTUS 110 LLC	LODE	ACTIVE	01/17/2020	2020
AMC459853	AMC459838	14 0050S 0050E 028	SW	\$15	CACTUS 110 LLC	LODE	ACTIVE	01/17/2020	2020
AMC459854	AMC459838	14 0050S 0050E 033	NW	\$17	CACTUS 110 LLC	LODE	ACTIVE	01/17/2020	2020
AMC459855	AMC459838	14 0050S 0050E 028	SW	\$18	CACTUS 1 10 LLC	LODE	ACTIVE	01/17/2020	2020

18 Lade claims × 165 | claim = 2970

All paid via EFT 08 | 25 | 2020

OCT 0 7 2020

ACCEPTED

BY TOU DATE 10 8 2020

SHOENIX, ARIZONA

195 6 V L-130 0707

BECEINED

48/6796

United States Department of the Interior Bureau of Land Management

DIV OF LANDS, MINRLS & ENERGY ONE N CENTRAL AVE PHOENIX, AZ 85004 -4427 Phone: 602-417-9200

	Receipt
No:	4816796

Transaction #: 4944385
Date of Transaction: 10/07/2020

CUSTOMER:

ELIM MINING USA INC
1545 INDUSTRIAL WAY
SPARKS,NV 89431-6013 US

LINE #	QTY	DESCRIPTION	REMARKS	UNIT PRICE	TOTAL
1	1.00	LOCATABLE MINERALS / MINING CLAIMS- NOT NEW-UNADJUD,ONE AUTH NO. ONLY / MINING CLAIM MONEY RECEIVED CASES: AMC459838/\$2970.00		- n/a -	2970.00
			TOTA	AL: \$2	2,970.00

		PAYMENT INFORMATION	N	
1	AMOUNT:	2970.00	POSTMARKED:	N/A
	TYPE:	CHECK	RECEIVED:	10/07/2020
	CHECK NO:	1081		
		ELIM MINING USA INC 1545 INDUSTRIAL WAY SPARKS NV 89431-6013 US		

DEMARKS	
PAYMENT ACCEPTED PER AD / PAY PORTAL REJECT	CT / MAINT 2021

This receipt was generated by the automated BLM Collections and Billing System and is a paper representation of a portion of the official electronic record contained therein.

MISCELLANEOUS



04/09/2020

To Whom It May Concern:

Given that the BLM Phoenix office public room is closed to walk-ins, please find enclosed a check in the amount of \$4050 and the originals of 18 lode claims. These claims have been recorded at Pinal County. Please process and return the originals to the following address (note new address is different than that shown on the business card).

Elim Mining USA 850 W Elliot Rd, Ste 106 Tempe, AZ 85284

It is understood via a 04/08/2020 phone call to 602-417-9200 and subsequent conversation with a very nice lady that the date stamp of this mailing serves to ensure that this application and associated fees is received as 'on-time'.

Please contact me at 7753974125 if any questions.

Sincerely,

Ian McMullan

enc

2020 APR IT A &

LOCATION NOTICES AMENDMENTS STATUS SHEET GEOREPORT/MTP

MINING CLAIM STATUS REPORT - Assessment Year 2020

Data Entered: 64/29 /2020	MTP Checked By: 04/29/2020 GEO Checked By: 04/29/2020
LEAD SERIAL NUMBER: AMC 459838	thru AMC 459855
NUMBER OF CLAIMS & TYPE:	CHARGES:
LODE	Processing Fee @ $$20 = $$
PLACER	Location Fee @ \$40 = \$ 720
ASSOCIATION PLACER	Maintenance Fee @ \$165 = \$ 3,970
MILL SITE	Add'l Maint Fee for Assoc Placer = \$
TUNNEL SITE	SUBTOTAL \$
TOTAL ACREAGE: Per Claim	Other Fees \$
(Placer Only)	Other Fees \$
NUMBER OF LOCATORS:	TOTAL \$ 4,050
DOCUMENTS RECEIVED VIA: Over-the-Counter []	
T R T R	SEC 33,34 SEC SEC SEC SEC
	SUBJ TO PL 359: Yes [] No []
SPLIT ESTATE: N/A[] SX[] PX[] OTHER	
SRHA [Was proper Notice filed if local	ited on SHRA Land? Yes [/] No []
RECONVEYED MINERALS ON BLM LAND REQUIRE OPENIN	(0
Open to Entry On N/	
	ω
COMMENTS/STATUS: VOID [] PARTIALLY VOID [OTHER [] NOITE (A2A 37	
One envelope says Apr. 14,	the other says Apr. 15th?
[] Claimant acknowledges that portions of the following cla	im(s) site(s) may be void or v POSTMARKED
	IMELY 4/15/2020
Printed Name of Claimant	Signature of Claimant
	DJUDICATION************************************

TOWNSHIP 5 SOUTH RANGE 5 EAST OF THE GILA AND SALT RIVER MERIDIAN, ARIZONA

PINAL COUNTY

				LONER SONORAN	FIELD OFFICE					

6		5		4		3		2		1
7		8		9		10		11		12
	00 4 40.00 3 40.0		0.00 4 40.00 3 4		4 40.00 3 4		00 4 40.00 3 40		May A	349 hima & Maricapa Ind Res 1.00 2 40.00 1 40.
100 14 40.00 13 40	00 5 40.00 16 40.0	0 17 40.00 18 40	3.00 5 40.00 6 4				1	1 1	,	100 17 40.00 18 40.
3.21 21 20.12 22 20	.05 12 20.00 11 19.9	7 10 19.87 9 19	9.69 12 19.62 11 1							8.25 10 18.14 9 18. 2 41.63 1 46.76
				12 34.63 11 34.60						5 45.14
	1087021 0/c 17		All Min	6	. 1	5	1-	4	. 1	3 6 45.38
1070899	/05516	u u								7 45.84
D/C AN Min	0/0		56 2/1	14/1912			4 39.09 3 39.19			2 39.79 11 39.93
99	10570:	56	1070 89 9 D/C All Min	21	:	3 40.76 40.76	02-89-0012 0/C	23	5 40.90	24
					-		. 7 -			
505233 0/C	1178303 0/C	1112487 0/C			1084701 0/C	1070899 0/C Al Min	90 0,1	0512 t	A 21393 25'	999756 D/C
930263	847340	969700	865815	MARINS	873799	915203	-			
a/t	29	0/0	0/0	28 - 0/2		7-0/0		26		25
948586 Q/C	1161943 D/C		865735 0/c	67/030 8/C	886206 D/C	1100500 D/C	989752 D/C	969763 0/C	1045830 0/C	944977 D/C
	PHY OBESES									
	32 0/t 32	1020352	rode.	An 401 7 3 1	102 0/0	4	505301 D/C	55 15		36
		1	*	S.P.30	838271 D/C					
	7 7 100 11 40.00 12 40.00 13 40.00 14 40.00 13 40.00 13 40.00 14 40.00 13 40.00 13 40.00 13 40.00 10 40.00 10 40.00 10 40.00 10 40.00 10 40.00 10 40.00 10 40.00 10 40.00 10 40.00 10 40.00 10 40.00 10 40.00 10 40.00 10 40.00 13 4	7 100 11 40.00 12 40.00 4 40.00 3 40.0 100 14 40.00 13 40.00 5 40.00 6 40.0 101 102 1	7 8 3.00 11 40.00 12 40.00 4 40.00 3 40.00 2 40.00 11 40.00 13 40.00 2 40.00 11 40.00 13 40.00 6 40.00 7 40.00 6 40.00 7 40.00 6 40.00 7 40.00 6 40.00 7 40.00	7 8 200 11 40.00 12 40.00 40.00 3 40.00 2 40.00 1 40.00 4 40.00 3 40.00 1 40.00 1 40.00 4 40.00 3 40.00 5 40.00 6 40.00 7 40.00 8 40.00 7 40.00 8 40.00 7 40.00 7 40.00 8 40.00 7 40	7 8 9 1.00 11 40.00 12 40.00 3 40.00 2 40.00 11 40.00 4 40.00 3 40.00 12 40.00 11 40.00 12 40.00 13 40.00 12 40.00 11 40.00 13 40.00 12 40.00 11 40.00 13 40.00 12 40.00 13 40.00 13 40.00 14 40.00 13 40.00 15 40.	7 8 9 100 11 40.00 12 40.00 4 40.00 3 40.00 2 40.00 11 40.00 4 40.00 3 40.00 12 40.00 1 40.00 4 40.00 3 40.00 12 40.00 13 40.00 4 40.00 5 40.00 13 40.00 5 40.00 14 40.00 5 40.00 14 40.00 5 40.00 5 40.00 5 40.00 14 40.00 5 40.	6 5 4 3 7 8 9 10 200 Tri 40.00 Tri 40.00 \$ 40.00 \$ 5 40.00 Tr 40.00 Tr 40.00 \$ 40.00 Tr 40.00 Tr 40.00 \$ 40.00 Tr 40.0	7 8 9 10 10 11 40.00 12 40.00 14 40.00 15 40.00 17 40.00 16 40.00 17 40.00 18	7 8 9 10 11 200 Tri 40.00 Ts	5 4 5 2 2 2 2 2 2 2 2 2 2 2 2 2 2 2 2 2

SCALE in chains

STATUS OF PUBLIC DOMAIN LAND AND MINERAL TITLES

ESURVEY		ORIGINAL SURVEY					
RACT NO	T	R	SEC	SUBDIVISION			
	_	\vdash	\vdash				
	_	\vdash	\vdash				
	_	-	\vdash				
	_		\vdash				
	_		\Box				
			1				

FOR ORDERS AFFECTING DISPOSAL OR USE OF
UNIDENTIFIED LANDS WITHDRAWN FOR CLASSIFICATION,
MINERALS, WATER AND/OR OTHER PUBLIC PURPOSES,
REFER TO INDEX OF MISCELLANEOUS DOCUMENTS.

CURRENT TO	LT	GSR Mer
3-2-2017	ACAD	T 5 S R 5 E



United States Department of the Interior

BUREAU OF LAND MANAGEMENT

Arizona State Office
One North Central Avenue, Suite 800
Phoenix, Arizona 85004-4427
www.blm.gov/az/
DEC 1 2 2019



In Reply Refer To: 3814 (9200) PB AZA37933

CERTIFIED MAIL - RETURN RECEIPT REQUESTED No. 9214 8901 9403 8301 9531 37

NOTICE

Cactus 110 LLC Attn: Ian McMullan

6909 W Ray Rd 15-123

Chandler, AZ 85226-1699

SRHA NOTICE OF INTENT

TO LOCATE MINING CLAIM

AZA37933

ADDITIONAL INFORMATION REQUIRED

On October 28, 2019, the Bureau of Land Management (BLM), Arizona State Office, received your Notice of Intent to Locate Mining Claims (NOITL) under the Stock Raising Homestead Act of 1916, (43 U.S.C. 29, as amended by Public Law 103-23, April 16, 1993) (the Act).

The notice was assigned serial number AZA37933. You must refer to this serial number in any correspondence with the BLM and when filing your new mining claim location notice(s).

Both statutory and regulatory requirements must be met when filing a NOITL. You have met all of the statutory requirements at 43 CFR 3838.10, therefore, the 90-day segregation period began on October 29, 2019, and will end on January 27, 2020.

One of the regulatory requirements listed at 43 CFR 3838.10 has not been met; however, this is a curable defect. If an Agent files the NOITL on behalf of a claimant, the NOITL must include proof that the agent is authorized to act on behalf of the claimant. Therefore, you must submit a copy of the notarized power of attorney or document authorizing Nyal Niemuth to act on your behalf as Agent.

Form 3830-3 (January 2017)

UNITED STATES DEPARTMENT OF THE INTERIOR BUREAU OF LAND MANAGEMENT

FORM APPROVED OMB NO. 1004-0114 Expires: January 31, 2020

83...

AZA 37933

NOTICE OF INTENT TO LOCATE A LODE OR PLACER MINING CLAIM(S) AND/OR A TUNNEL SITE(S) ON LANDS PATENTED UNDER THE STOCK RAISING HOMESTEAD ACT OF 1916, AS AMENDED BY THE ACT OF APRIL 16, 1993

Homestead Patent Number

1004241

LIAOT	WHOM IT	MAY	CONCERN:

This notice is filed under Public Law No. 103-23 of April 16, 1993 (107 Stat. 60), entitled "An Act to amend the Stock Raising Homestead Act to resolve certain problems regarding subsurface estates, and for other purposes." The undersigned place(s) all interested parties on notice that, within 90 days of filing this notice with the Bureau of Land Management (BLM) and after 30 days from the date of receipt of a copy of this notice by the surface owner(s) of a record, the undersigned intend(s) to enter the lands described below to explore for a valuable mineral deposit(s) and to locate a mining claim(s), and/or tunnel site(s), as provided under the mining laws of the United States (30 U.S.C. 22, et seq.). The area covered by this notice and all other notices filed by the undersigned and any affiliate(s) of the undersigned, and which continue to be in effect on the date of this filing does not exceed 6,400 acres of such land in any one State and 1,280 acres of such land for a single entity. This notice, for a single State and surface of ownership, covers the following lands:

(30 U.S.C. 22, et seq. undersigned, and whi	osit(s) and to locate a mining cla). The area covered by this notic ch continue to be in effect on the and for a single entity. This notice	ce and all other notices filed the date of this filing does no	d by the undersigned and an ot exceed 6,400 acres of such	y affiliate(s) of the hall and in any one State and
1/4	SECTION	TOWNSHIP	RANGE	MERIDIAN
NE1/4	33	Township 5 South	Range 5 East	GSRM
E1/2NW1/4	33	Township 5 South	Range 5 East	GSRM .
W1/2NW1/4	33	Township 5 South	Range 5 East	GSRM
in Pinal		County, State o	f Arizona	
	er(s), and mailing address(es) of affected dix A for list of surface owne	rs Cactus	s 110 LLC	address(es) of person(s) filing this notice
J		6909 V	V Ray Road 15-123, Cha	ndler, AZ 85226
surface resources and	he proposed casual use explora do not involve the use of mecl xic or hazardous materials): king mining claims		pment, explosives, the cons	

Date(s) on which such activities will take place: between December 12, 2019 and January 24, 2020

The above described activities will be managed by: Cactus 110 LLC, Attention: lan McMullan 6909 W. Ray Road 15-123 Mailing Address HOENIX, ARIZONA Chandler, AZ 85226 Phone Number (include area code) 775-397-4125 day of October Dated this 28th 20 19 13 Signature of: Nyai Niemuth (agent) (Affiliate) 18 U.S.C. 1001 and 43 U.S.C. 1212 make it a crime for any person knowingly and willfully to make to any department or agency of the United States any false, fictitious or fraudulent statements or representations as to any matter within its jurisdiction.

Attached is a map showing the existing access routes proposed to be used for casual use exploration purposes, primary areas of interest,

RECORDER'S STAMP

NOTICES

The Privacy Act and 43 CFR 2.223(d) require that you be furnished with the following information in connection with the information requested by this form.

AUTHORITY: 43 U.S.C. 299(b) and 43 CFR subpart 3814 and part 3838 permit collection of the information requested by this form.

PRINCIPAL PURPOSE: The BLM will use the information you provide to verify that you have complied with the pre-location requirements at 43 U.S.C. 299(b) and 43 CFR subpart 3814 and part 3838, and are therefore qualified to locate and record mining claims on land patented under the Stock Raising Homestead Act.

ROUTINE USES: The BLM will only disclose this information in accordance with the provisions at 43 CFR 2.231(b) and (c).

EFFECT OF NOT PROVIDING INFORMATION: Disclosure of the requested information is required by 43 U.S.C. 299(b) and 43 CFR subpart 3814 and part 3838 for mining claimants who desire to locate a mining claim or tunnel site on land previously patented under the Stock Raising Homestead Act. Failure to comply and submit all the requested information or to complete this form will delay the BLM's processing of the form or may preclude the BLM's acceptance of your notice of intent to locate (NOITL) a mining claim or site on lands patented under the Stock Raising Homestead Act. Failure to comply with the requirements of 43 U.S.C. 299(b) and 43 CFR subpart 3814 and part 3838 will void your NOITL. Mining claims or sites located under a void NOITL are null and void from the beginning and will be cancelled by the BLM.

The Paperwork Reduction Act requires us to tell you that:

and types of activities to be conducted.

The BLM collects this information to determine whether or not you are qualified to locate a lode or placer mining claim and/or tunnel site on lands patented under the Stock Raising Homestead Act.

Submission of the requested information is necessary to obtain or retain a benefit.

You do not have to respond to this or any other Federal agency-sponsored information collection unless it displays a currently valid OMB control number.

BURDEN HOURS STATEMENT: Public reporting burden for this form is estimated to average 25 minutes per response, including the time for reviewing instructions, gathering and maintaining data, and completing and reviewing the form. You may submit comments regarding the burden estimate or any other aspect of this form to: U.S. Department of the Interior, Bureau of Land Management (1004-0114), Bureau Information Collection Clearance Officer (WO-630), 1849 C St., N.W., Mail Stop 401 LS, Washington, D.C. 20240.

NOITL APPENDIX A

Surface Ownership

Name(s), telephone number(s), and mailing address(es) of affected surface owner(s):

ARCUS COPPER MOUNTAIN HOLDINGS LLC, a Delaware LLC - 50%

ARCUS FOREVER 7 LLC, an Arizona LLC - 30%

EAST PIONEER-ARCUS COPPER MOUNTAIN LLC, an Arizona LLC - 16.4706%

ARCUS & ARETE CAPITAL INVESTMENTS LLC, an Arizona LLC - 3.5294%

All receive mail:

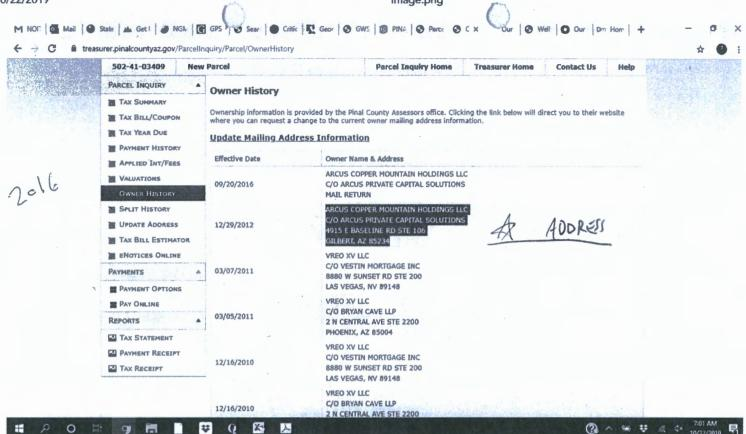
C/O ARCUS PRIVATE CAPITAL SOLUTIONS 4915 E BASELINE RD., STE 106 GILBERT, AZ 85234

Phone: 480-305-7070

2019 OCT 28 P 1: 04

ECEIVED

44.0



PHOENIX, ARIZONA 2019 OCT 28 P 1: 05

CHAS TITLE & ESCROL

When recorded, return to:

Andrew Martin Arcus Private Capital Solutions, LLC 4915 E. Baseliné Road, Suite 105 Gilbert, Arizona, 85234



OFFICIAL RECORDS OF PINAL COUNTY RECORDER **LAURA DEAN-LYTLE**

DATE/TIME: 12/13/2012 1344

FEE:

\$11.00

PAGES:

FEE NUMBER: 2012-107272



SPECIAL WARRANTY DEED

For Ten-Dollars (\$10,00) and other good and valuable consideration, the receipt and sufficiency of which are hereby acknowledged, VREO XV, LLC, a Nevada limited liability company ("Grantor"), hereby grants, sells and conveys to ARCUS COPPER MOUNTAIN HOLDINGS, LLC, a Delaware limited liability company, as to an undivided 50.0000% interest, ARCUS FOREVER 7, LLC, an Arizona limited liability company, as to an undivided 30.0000% interest, EAST PIONEER-ARCUS_COPPER MOUNTAIN, LLC, an Arizona limited liability company, as to an undivided 16.4706% interest, and ARCUS & ARETE CAPITAL INVESTMENTS, LLC, an Arizona limited liability company, as to an undivided 3.5294% interest (collectively, the "Grantee"), that real property located in Pinal County, Arizona and legally described on Exhibit A attached hereto and incorporated herein by this reference and all improvements thereon, if any, (the "Property") together with Grantor's right, title and interest, if any, in and to: (i) all rights of way, easements, and water rights used in connection with or appurtenant to the real property, if any, (ii) any adjoining strips or gores of property and any land lying within the bed of any adjoining street, highway or waterway (iii) all minerals and water rights thereto, and (iv) any other rights or privileges appurtenant to such real property or used in connection therewith.

SUBJECT TO: current taxes not yet due and payable, assessments and any other liens arising therefrom, all reservations in patents, deed restrictions, if any, all easements, rights of way, covenants, conditions, restrictions, encroachments, liens, encumbrances, obligations and liabilities as may appear of record, and all other matters that can be determined by a visual inspection or a complete and accurate survey of the Property.

Notwithstanding any warranty which may otherwise be implied from the use of any word, phrase or clause herein, Grantor warrants title to the Property, subject to the matters referred to above, only against its own acts, but not the acts of any others.

[Signature appears on the following page]

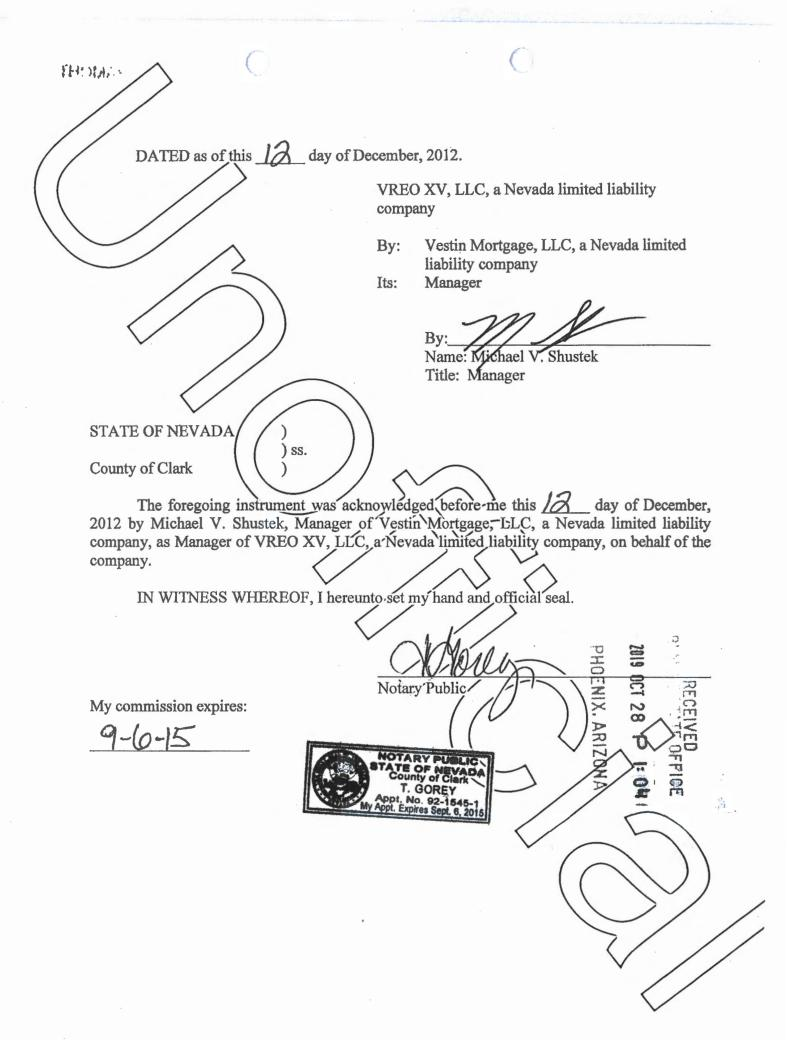


EXHIBIT A

To Special Warranty Deed Legal Description of Property

Parcel No. 1:

All of Section 15, Township 5 South, Range 5 East of the Gila and Salt River Base and Meridian, Pinal County, Arizona.

Parcel No. 2:

The Northeast quarter, the South half of the Northwest quarter, the North half of the Southeast quarter, and Government Lot No. 3 of Section 16, Township 5 South, Range 5 East of the Gila and Salt River Base and Meridian, Pinal County, Arizona.

Parcel No. 3:

The Northeast quarter and the South half of Section 21, Township 5 South, Range 5 East of the Gila and Salt River Base and Meridian, Pinal County, Arizona.

Parcel No. 4:

The South half and the Northeast quarter of Section 28, Township 5 South, Range 5 East of the Gila and Salt River Base and Meridian, Pinal County, Arizona;

Except the Southeast quarter of the Southeast quarter of the Northeast quarter, and the East half of the East half of the Southeast quarter of Section 28, Township 5 South, Range 5 East of the Gila and Salt River Base and Meridian, Pinal County, Arizona.

Parcel No. 5:

The North half of Section 33, Township 5 South, Range 5 East of the Gila and Salt River Base and Meridian, Pinal County, Arizona.

Excepting therefrom all coal and other mineral deposits, as reserved by the United State of America in Patent recorded as Book 45 of Deeds, page 521.

A FEIDAVIT OF PROPERTY VALUE	FOR RECORDER'S USE ONLY
AFFIDAVIT OF PROPERTY VALUE	
1. ASSESSOR'S PARCEL IDENTIFICATION NUMBER(S)	DINIAL COUNTY
Primary Parcel: 502 - 25 - 019 - 0 BOOK MAP PARCEL SPLIT	PINAL COUNTY
Does this sale include any parcels that are being split / divided?	DATE/TIME: 12/13/2012 1344
Check one: Yes No V	FEE NUMBER: 2012-107272
How many parcels, other than the Primary Parcel, are Included	
In this sale? 14	
Please list the additional parcels below (attach list if necessary): (1) See Exhibit B (2)	
	·
(3) (4)	10. SALE PRICE: \$ 8,313,597 00
2. SELLER'S NAME AND ADDRESS: VREO XV, LLC	10. SALE PRICE: \$ 8,313,597 00
8880 West Sunset Road, Suite 200	11, DATE OF SALE (Numeric Digits): 06/12
	Month / Year
Las Vegas, NV-89148	12. DOWN PAYMENT \$ 8,313,597 00
3. (a) BUYER'S NAME AND ADDRESS:	13. METHOD OF FINANCING:
See Exhibit B c/o ARCUS Private Capital Solutions	a. Cash (100% of Sale Price) e. New loan(s) from financial institution:
4915 East Baseline Road, Suite 105	b. ☐ Barter or trade (1) ☐ Conventional
Gilbert, AZ 85234	c. ☐ Assumption of existing loan(s) (2) ☐ VA
(b) Are the Buyer and Seller related? Yes No 🗹	f. Other financing; Specify:
If Yes, state relationship:	d. Seller Loan (Carryback)
4. ADDRESS OF PROPERTY:	14. PERSONAL PROPERTY (see reverse side for definition);
Vacant land within the City of Casa Grande, Pinal	(a) Did the Sale Price in Item 10 include Personal Property that
County, Arizona	Impacted the Sale Price by 5 percent or more? Yes No
5. MAIL TAX BILL TO:	(b) If Yes, provide the dollar amount of the Personal Property:
Same as Paragraph 3(a)	\$ 00 AND
/_/	briefly, describe the Personal Property:
	15. PARTIAL INTEREST: If only a partial ownership interest is being sold,
6. PROPERTY TYPE (for Primary Parcel): NOTE: Check Only One Box	briefly describe the partial interest: N/A
a. 🗹 Vacant Land f. 🔲 Commercial or Industrial Use	16. SOLAR / ENERGY EFFICIENT COMPONENTS
b. Single Family Residence g. Agricultural	(a) Did the Sale Price in Item 10 Include eplar energy devices, energy
c. Condo or Townhouse h. Mobile or Manufactured Home	efficient building components, renewable energy equipment or
d. ☐ 2-4 Plex ☐ Affixed ☐ Not Affixed ☐ Other Use; Specify:	combined heat and power systems and impacted the Sala Price by
e. Apartment Building	5 percent or more? Yes 1
7. RESIDENTIAL BUYER'S USE: If you checked b, c, d or h in item 6	If Yes, briefly describe the solar / energy ficient amponents
above, please check one of the following:	
a. To be used as a primary residence. b. Owner occupied, not a	
primary residence.	17. PARTY COMPLETING AFFIDAVIT (Name, Address, Phone Number):
a "family member."	Thomas Title & Escrow, LLC
See reverse side for definition of a "primary residence" or "family member."	16435 North Scottsdale Road, Suite 405
8. If you checked e or f in Item 6 above, indicate the number of units:	Scottsdale, AZ 85254) (480) 222-1116
For Apartments, Motels / Hotels, Mobile Home / RV Parks, etc. 9. TYPE OF DEED OR INSTRUMENT (Check Only One Box):	18. LEGAL DESCRIPTION (attach copy If necessary):
a. Warranty Deed d. Contract or Agreement	See Exhibit A attached hereto and made a part hereof
b. ☑ Speçíai Warranty Deed e. ☐ Quit Claim Deed	
c. Joint Tenancy Deed f. Other:	
THE UNDERSIGNED BEING DULY SWORN, ON OATH, SAYS THAT THE FO	REGOING INFORMATION IS A TRUE AND CORRECT STATEMENT OF THE
FACTS PERTANING TO THE TRANSFER OF THE ABOVE DESCRIBED PRO	PERTY.
Mull le	Mulling !
Signature of Seller / Agent	Signature of Buyer / Agent
State of HN ZONZ County of MONLOJZ	State of Anzonz, County of Mancola
Subscribed and sworn to before me on this 13 day of 12 20 12	Subscribed and sworn to before me or this 2 day of Vec 2017
Notary Public The Day of the State of the St	Notary Public Dividual A
Notary Expiration Date 8 9 4 NOTARY PUBL	Rotary Expiration Date 8-9-14 NOTARY PUBLIC
DOR FORM 82162 (08/2012) STATE OF ARIZO Maricopa Coun	JNA STATE OF AHIZONA
KRISTINA HAN	N WANTED AND A SECOND AND A SECOND ASSESSMENT AND A SECOND ASSESSMENT ASSESSM
My Commission Expires 08/09	
	Management of the second control of the seco

EXHIBIT A

Parcel No. 1:

All of Section 15, Township 5 South, Range 5 East of the Gila and Salt River Base and Meridian, Pinal County, Arizona.

Parcel No. 2:

The Northeast quarter, the South half of the Northwest quarter, the North half of the Southeast quarter, and Government Lot No. 3 of Section 16, Township 5 South, Range 5 East of the Gila and Salt River Base and Meridian, Pinal County, Arizona.

Parcel No. 3:

The Northeast quarter and the South half of Section 21, Township 5 South, Range 5 East of the Gila and Salt River Base and Meridian, Pinal County, Arizona.

Parcel No. 4:

The South half and the Northeast quarter of Section 28, Township 5 South, Range 5 East of the Gila and Salt River Base and Meridian, Pinal County, Arizona;

Except the Southeast quarter of the Southeast quarter of the Northeast quarter, and the East half of the East half of the Southeast quarter of Section 28, Township 5 South, Range 5 East of the Gila and Salt River Base and Meridian, Pinal County, Arizona.

Parcel No. 5:

The North half of Section 33, Township 5 South, Range 5 East of the Gila and San River Base and Meridian, Pinal County, Arizona.

Excepting therefrom all coal and other mineral deposits, as reserved by the United State of America in Patent recorded as Book 45 of Deeds, page 521.

EXHIBIT B

Section 1: Assessor's Parcel Identification Numbers

> There are a total of 15 Assessor's Parcel Identification Numbers, none of which are being split. The Assessor's Parcel Identification Numbers are:

- 502-25-0190
- 502-26-0030
- 502-33-0040
- 502-37-001A 4.
- 502-37-001B 5.
- 502-37-001C
- 502-37-001D
- 502-37-0040
- 502-37-005A 9.
- 502-37-005B 10. 502¹37-005C 11.
- 12. 502-37-006A
- 13. 502-41-0340
- 502-41-0350 14.
- 15. 502-41-0360

Section 3(a): Buyers Name and Address

ARCUS Copper Mountain Holdings, LLC, a Delaware limited liability company, as to an undivided 50.000% interest;

ARCUS Forever 7, LLC, an Arizona limited liability company, as to an undivided 30.0000% interest:

East Pioneer-ARCUS Copper Mountain, LLC, an Arizona limited liability company, as to an undivided 16.4706% Interest; and

ARCUS & ARETE Capital Investments, LLC, an Arizona limited liability company, as to an undivided 3.5294% interest

c/o ARCUS Private Capital Solutions 4915 East Baseline Road, Suite 105 Gilbert, Arizona 85234


E.		D U	/ 40	Factoria - N	
4	Search	Kesuits	(48	Entries)	

open	
1	_

			Print Vic	ew
Parcel Number	Owner Name	Mailing City	& State	
502-41-0340	ARCUS & ARETE CAPITAL INVESTMENTS LLC	GILBERT		AZ
502-41-0350	ARCUS & ARETE CAPITAL INVESTMENTS LLC	GILBERT		AZ
502-41-0360	ARCUS & ARETE CAPITAL INVESTMENTS LLC	GILBERT		AZ
502-41-0360	ARCUS COPPER MOUNTAIN HOLDINGS LLC			
502-41-0350	ARCUS COPPER MOUNTAIN HOLDINGS LLC			
502-41-0340	ARCUS COPPER MOUNTAIN HOLDINGS LLC			
502-41-0340	ARCUS FOREVER 7 LLC	GILBERT		A
502-41-0350	ARCUS FOREVER 7 LLC	GILBERT		A
502-41-0360	ARCUS FOREVER 7 LLC	GILBERT		A
502-41-0150	BORCHERT INVESTMENTS LLLP	TUCSON		A
502-41-0020	BORCHERT INVESTMENTS LLLP	TUCSON		A
502-41-0030	BORCHERT INVESTMENTS LLLP	TUCSON		A
502-41-0040	BORCHERT INVESTMENTS LLLP	TUCSON		A
502-41-0050	BORCHERT INVESTMENTS LLLP	TUCSON		A
502-41-0060	BORCHERT INVESTMENTS LLLP	TUCSON		A
502-41-0260	BORNHORST DALE R	CASA GRANDE		A
502-41-0070	DE LA CRUZ FELIX	PHOENIX		A
502-41-0340	EAST PIONEER-ARCUS COPPER MOUNTAIN LLC	GILBERT		A
502-41-0360	EAST PIONEER-ARCUS COPPER MOUNTAIN LLC	GILBERT		A
J 0 2 1 2 0 0 0 0	EAST PIONEER-ARCUS COPPER MOUNTAIN LLC	GILBERT		A

*The data presented on this website is deemed reliable but not guaranteed. This information should be used for informational use only and does not constitute a legal document for the description of these properties. The Pinal County Assessor's Office disclaims any responsibility or liability for any direct or indirect damages resulting from the use of this data.

Parcel Search*





Search Results (48 Entries)



Map:

Parcel Details (502-41-0340)



C/O ARCUS PRIVATE CAPITAL

Previous year valuations are subject to change as prescribed in the Arizona Revised Statutes. All changes in value manot be reflected in this data. For updated/correct figures, please refer to the Treasurer's Office website.

				9	Compara	ble Properties	& Link to This Parcel Print View
Parcel N	umbe	r 502-41-03	340 sh	ows the	followin	g information	n for Tax Year: 2020 ▼ Tax Year Chart
Parcel N	umbe	r: 502-41-	0340 (<u>\</u>	/iew Tax I	nfo)	Primary Ow	ner: ARCUS COPPER MOUNTAIN HOLDINGS LLC
Section:	33	Township:	05S	Range:	05E	Name 2:	

Property Description: (What is this?)

Tax Bill Mailing Address

Grnd Flr Perim: 0

Const year: 0

W1/2 NW OF SEC 33-5S-5E 80.00 AC

Assessor Parcel Viewer

Address: MAIL RETURN

City:

State:

In C/O:

Zip Code:

0

Date o	f Sale	12	/13/2012			Proper	rtv A	Address (L	oca	tion):			
						Поре		iddi C55 (E					
Sale A	mount	: \$8	,313,597.00										
Docum	nent(s)):				Subdiv	/isio	n:					
2012-1						Unit:		Block:		Lot:		Phase:	
2009-0 2006-0 2003-0	01533					Cabine	et:		S	Slide:		. 33	
				Yes	No					PHOENIX. ARIZONA	130 CI		
Wido	w				X					X. A	0	RECEIVED	
Wido	wer				X					RIZO	7		
Disab	oled				X					A		2 8	- A
Senio	or Freez	e			X				,				_ 42
Imp:	0.00	Item:											

Stories: Total Sq.	0	
--------------------	---	--

Parcel Size:	80.00					
Size Indicator:	Acres	Acres				
Tax Area Code:	0402 (Rates current as of 2018)					
Use Code:	0004	0004				
Land Legal Class:	02RL - Vacant Land / Non-Profit Imp					
Impr. Legal Class:						
Full Cash Value (FCV):	\$80,000.00 % COMPARABLE PROPER					
Limited Value (LPV):	\$820.00					
Real Property Ratio:						
Assessed FCV:	\$12,000.00					
Assessed LPV:	\$123.00					

Attached Personal Property:	No Personal Property Listed
-----------------------------	-----------------------------

*The data presented on this website is deemed reliable but not guaranteed. This information should be used for informational use only and does not constitute a legal document for the description of these properties. The Pinal County Assessor's Office disclaims any responsibility or liability for any direct or indirect damages resulting from the use of this data.

2019 OCT 28 P 1: 01
PHOENIX. ARIZONA

Parcel Search*



Link to This Parcel

0

1	A		
Ł		٩	
-		4	
	•	-	

Search Results (48 Entries)



Parcel Details (502-41-0350)



Print View

Previous year valuations are subject to change as prescribed in the Arizona Revised Statutes. All changes in value ma not be reflected in this data. For updated/correct figures, please refer to the Treasurer's Office website.

Comparable Properties

Parcel Number 502-41-0350 shows the following information for Tax Year: 2020 ▼ Tax Year Chart									
Parcel N	lumbe	r: 502-41-	0350 (<u>v</u>	/iew Tax I	info)	Primary Owner:	ARCUS COPPER MOUNTAIN HOLDINGS LLC		
Section	33	Township:	05S	Range:	05E	Name 2:			
Мар:	Assesso	or Parcel Vie	wer			In C/O: C/O ARCUS PRIVATE CAPITA			
Propert	y Desc	ription: (W	hat is th	nis?)		Tax Bill Mailing Address			
E1/2 NV	V OF SE	C 33-5S-5E	80.00	AC		Address: MAIL RETURN			
						City:			

State:

Zip Code:

Date of Sale:	12/13/2012			Property	Address (L	ocation):	
Sale Amount:	\$8,313,597.00						
Document(s):				Subdivis	ion:		
2012-107272				Unit:	Block:	Lot:	Phase:
2009-076748 2006-001533 2003-088002				Cabinet:		Slide:	30 7.
		Yes	No			HOENIX, ARIZONA	
Widow			X			×	CEIV 28
Widower			X			RIZO	RECEIVED OFFICE
Disabled			X			A	T S
Senior Freeze			X		,		1.58

Imp:	0.00	Item:		,
 Const	year:	0	Grnd Flr Perim:	0

Stories:

Total Sq.

0

Parcel Size:	80.00	80.00						
Size Indicator:	Acres							
Tax Area Code:	0402 (Rates current as of 2018)							
Use Code:	0004							
Land Legal Class:	02RL - Vacant Land / Non-Profit Imp							
Impr. Legal Class:								
Full Cash Value (FCV):	\$80,000.00	% COMPARABLE PROPERTIES						
Limited Value (LPV):	ted Value (LPV): \$820.00							
Real Property Ratio:								
Assessed FCV:	\$12,000.00							
Assessed LPV:	\$123.00							

tached Personal Property:	No Personal Property Listed
---------------------------	-----------------------------

*The data presented on this website is deemed reliable but not guaranteed. This information should be used for informational use only and does not constitute a legal document for the description of these properties. The Pinal County Assessor's Office disclaims any responsibility or liability for any direct or indirect damages resulting from the use of this data.

2119 OCT 28 P 1: 01

Parcel Search*

Start a New Search

ŗ.,	7		
l	г	h	
ᆫ	Ł	1	
	ь		

Search Results (48 Entries)

Parcel Details (502-41-0360)

open 🖶
open 🖡

Previous year valuations are subject to change as prescribed in the Arizona Revised Statutes. All changes in value may not be reflected in this data. For updated/correct figures, please refer to the Treasurer's Office website.

Comparable Properties

% Link to This Parcel

Print View

Parcel Number 502-41-0360 shows the following information for Tax Year: 2020 ▼ Tax Year Chart

Parcel N	lumbe	r: 502-41-	0360 (7	/iew Tax I	Primary Owner:	ARCUS COPPER MOUNTA HOLDINGS LLC	
Section:	33	Township:	05S	Range:	05E	Name 2:	
Мар:	Assesso	or Parcel Vie	wer			In C/O:	C/O ARCUS PRIVATE CAP SOLUTIONS
Property	y Desc	ription: (W	nat is th	nis?)		Tax Bill Mailing	Address
NE OF S	EC 33-	5S-5E 160.0	0 AC			Address:	MAIL RETURN
						City:	,
						State:	
						Zip Code:	0

Date of Sale:	12/13/2012			Property	Address (L	ocation):	
Sale Amount:	\$8,313,597.00						
Document(s):				Subdivis	ion:		
2012-107272				Unit:	Block:	Lot:	Phase:
2009-076748 2006-001530 2004-057484				Cabinet:		Slide:	-
		Yes	No			HOENIX,	OCT RE
Widow			X				CEIVI 28
Widower	·		X			ARIZONA	ED OFFICE
Disabled			X			· A	8 A
Senior Freeze			X				4

Imp:	0.00	Item:		
Const	year:	0	Grnd Flr Perim:	0

Stories:	otal Sq: 0	

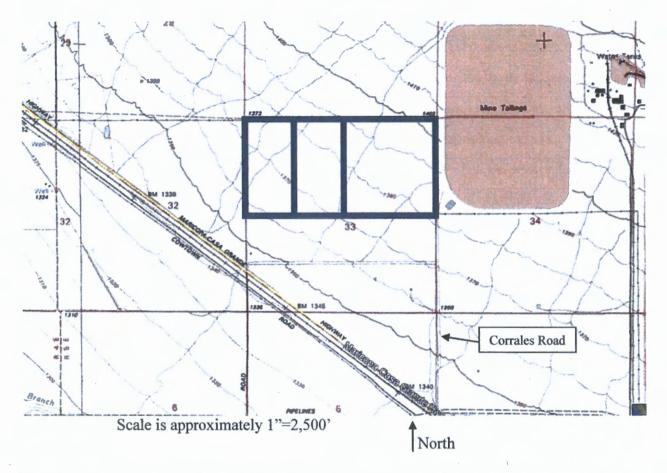
Parcel Size:	160.00	
Size Indicator:	Acres	
Tax Area Code:	0402 (Rates current as of 2018)	
Use Code:	0004	,
Land Legal Class:	02RL - Vacant Land / Non-Profit Imp	
Impr. Legal Class:		,
Full Cash Value (FCV):	\$160,000.00	% COMPARABLE PROPERTIES
Limited Value (LPV):	\$1,640.00	
Real Property Ratio:		
Assessed FCV:	\$24,000.00	
Assessed LPV:	\$246.00	

ttached Personal Property:

2019 OCT 28 P 1= 0.0

^{*}The data presented on this website is deemed reliable but not guaranteed. This information should be used for informational use only and does not constitute a legal document for the description of these properties. The Pinal County Assessor's Office disclaims any responsibility or liability for any direct or indirect damages resulting from the use of this data.

NOITL Map



The above map depicts portions of GSRM, AZ, Townships 5 and 6 North, Ranges 4 and 5 East.

The Notice of Intention To Locate (NOITL) is for 3 parcels located Gila Salt River Meridian, Arizona, T. 5 S., R. 5 E., sec. 33, NE1/4, E1/2NW1/4, and W1/2NW1/4. The area described totals 320 acres and is depicted by the blue outlines on the map.

Access is via the Maricopa Casa Grande Highway, then north on Corrales Road to the SE corner of the property.

2019 OCT 28 P 1- O4
PHOENIX, ARIZONA

NSL RESOURCES

More than just properties and data

Nyal Niemuth

NSL Resources LLC 2149 E. Belmont Phoenix, Arizona 85020 Cell: 602-266-0244 nyalniemuth2@gmail.com nslresourcesllc@gmail.com



U.S. Postal Service
Contract Station 24
Karen's Hallmark
10639 N 32 St
Phoenix AZ 85028
(602) 996-1610
DATE 10/28/2019 MON TIME 14:54

1st CL METER \$1.15
CERTIFIED \$3.50
RTN RECEIPT \$7.85
TOTAL \$7.45

CREDIT \$7.45
Post Office Hours:
Mon-Thurs 9-6, Fri 9-5
Sat 9-4:30, Sun 11-4
Thank You For Your Business!
WWW.USPS.gov

USPS Phone 1-800-275-8777 CW No.680849 00003

PHOENIX, ARIZONA

MENERAL OFFICE

RECEIVED

部で

2819 NOV -8 A 10 431

PHOENIX, ARIZONA



USPS Tracking[®]

FAQs >

Track Another Package +

Remove X

Tracking Number: 70191120000029664846

Your item was returned to the sender on October 30, 2019 at 3:23 pm in GILBERT, AZ 85234 because the address was vacant or the business was no longer operating at the location and no

further information was available.

Alert

October 30, 2019 at 3:23 pm Vacant GILBERT, AZ 85234

Text & Email Updates

Confirmation - We Received Your Request

70191120000029664846

Your updates will be sent to:

nyalniemuth2@gmail.com

When new tracking activity is available, you'll get notifications based on your selections.

Tracking History

October 30, 2019, 3:23 pm

Vacant

GILBERT, AZ 85234

Your item was returned to the sender on October 30, 2019 at 3:23 pm in GILBERT, AZ 85234 because the address was vacant or the business was no longer operating at the location and no further information was available.

October 30, 2019

In Transit to Next Facility

October 29, 2019, 11:16 am
Departed USPS Regional Facility
PHOENIX AZ DISTRIBUTION CENTER ANNEX

October 28, 2019, 11:37 pm

Arrived at USPS Regional Facility
PHOENIX AZ DISTRIBUTION CENTER ANNEX

October 28, 2019, 3:17 pm Arrived at USPS Facility PHOENIX, AZ 85032 2019 NOV -8 A ID-

eedback

Product Information

See Less ^

Can't find what you're looking for?

Go to our FAQs section to find answers to your tracking questions.

FAQs



Brown, Pauline <paulinebrown@blm.gov>

[EXTERNAL] NOITL AZA 37933

3 messages

nyalniemuth2@gmail.com <nyalniemuth2@gmail.com> To: "paulinebrown@blm.gov" <paulinebrown@blm.gov>

Thu, Nov 14, 2019 at 5:32 PM

Hello Pauline Brown,

I mailed the NOITL AZA 37933 a second time. Working with the USPS I learned that the Arcus Capitol Inv. LLC is located in Suite 105, not 106, and directed the notice be delivered there. I have just received the return receipt signed by Arcus.

Scans of both sides of the signed return receipt and photo of NOITL mailing are in the attached pdf.

Please confirm that you have received this email and attachment.

Let me know if there are any other requirements or issues regarding the NOITL.

Thank you for your assistance.

Regards,

Nyal Niemuth

Niemuth Consulting LLC

2149 E. Belmont

Phoenix, AZ 85020

Mobile 602-266-0244

nyalniemuth2@gmail.com

Sent from Mail for Windows 10

NOITL AZA 37933 USPS Return Receipt.pdf 3413K

Brown, Pauline <paulinebrown@blm.gov> To: nyalniemuth2@gmail.com

Mon, Nov 18, 2019 at 8:39 AM

What is the date stamp on the envelope? I can only read \$007.45

The USPS service shows that the celed mailing was returned to the original sender, which to my understanding would be you.

Was this the first mailing and did you re-send the letter to the correct address? If so that is the information I need...

Thank you,

[Quoted text hidden]

PAULINE BROWN LAND LAW EXAMINER **BUREAU OF LAND MANAGEMENT** ARIZONA STATE OFFICE ONE NORTH CENTRAL AVE, STE 800 PHOENIX, AZ 85004-4427 OFFICE: (602) 417-9360

Nyal Niemuth <nyalniemuth2@gmail.com> To: "Brown, Pauline" <paulinebrown@blm.gov> Tue, Nov 19, 2019 at 3:02 PM

Hi Pauline Brown,

The date is 11/8/2019. A copy of my Certified Return receipt is attached as pdf. This was for the second mailing. It was delivered to the correct address where it was received and signed by Arcus.

Let me know if you have any other questions. Thanks again for your assistance.

P.S. You may receive this email twice, I'm having problems with my mail app.

[Quoted text hidden]

Nyal

NOITL AZA 37933 USPS receipt 2019-11-08.pdf 1399K

SENDER: COMPLETE THIS SECTION	COMPLETE THIS SECTION ON DE	LIVERY
 ■ Gomplete items 1, 2, and 3. ■ Print your name and address on the reverse so that we can return the card to you. ■ Attach this card to the back of the mailpiece, or on the front if space permits. 1. Article Addressed to: ARCUS PRIVATE CAPITAL INC. LLC 4915 E. BASELINE, STE 106 GILBERT, AZ 85234 GILBERT, AZ 85234 	A. Signature X Aw Miss B. Received by (Printed Name) My Niesz D. Is delivery address different from its If YES, enter delivery address below	
9590 9402 4741 8344 2096 42 2. Article Number (Transfer from service label) 7018 0680 0002 2047 3446	☐ Adult Signature ☐ ☐ Adult Signature Restricted Delivery ☐ ☐ Certified Mail® ☐ Certified Mail Restricted Delivery ☐ ☐ Collect on Delivery ☐ ☐ Collect on Delivery ☐ ☐ Insured Mail ☐ ☐	Priority Mail Express® Registered Mail™ Registered Mail Restricte Delivery Return Receipt for Merchandise Signature Confirmation™ Signature Confirmation Restricted Delivery
PS Form 3811, July 2015 PSN 7530-02-000-9053	(over \$500)	nestic Return Receipt

USPS TRACKING#





First-Class Mail Postage & Fees Paid USPS Permit No. G-10

9590 9402 4741 8344 2096 42

United States Postal Service

Sender: Please print your name, address, and ZIP+4® in this box

NIEMUTH CONSULTING LLC % NYAL NIEMUTH 2149 E. BELMONT AVE PHOEMIX, AZ 85020

and depend and the second property and the person of the p





U.S. Postal Service Contract Station 24 Karen's Hallmark 10639 N 32nd St Phoenix AZ 85028 (602) 996-1610 DATE 11/08/2019 FRI TIME 16:04

1st CL METER

TOTAL

\$7.45

\$7.45

CREDIT

\$7.45

Post Office Hours: Mon-Thurs 9-6, Fri 9-5

Sat 9-430, Sun 11-4

Thank You For Your Business!

www.USPS.gov

USPS Phone 1-800-275-8777

No.880975 00002

SENDER: COMPLETE THIS SECTION	CONFLETE THIS SECTION ON DI	-LIVED V
■ Complete items 1, 2, and 3. Print your name and address on the reverse so that we can return the card to you. Attach this card to the back of the mailpiece, or on the front if space permits. 1. Article Addressed to: ARCUS PRIVATE CAPTAL INC. LICUSE E. BASELINE, STE 106 GILBERT, AZ 85234	A. Signature X Awy Moz B. Received by (Printed Name) MY OS Z D. Is delivery address different from If YES, enter delivery address be	
9590 9402 4741 8344 2096 42 2. Article Number (Transfer from service label) 7018 0680 0002 2047 3446	☐ Adult Signature ☐ Adult Signature Restricted Delivery ☐ Certified Mail® ☐ Certified Mail Restricted Delivery ☐ Collect on Delivery ☐ Collect on Delivery Restricted Delivery	I Priority Mali Express® I Registered Mail™ I Registered Mali Restricte Delivery I Return Recelpt for Merchandise I Signature Confirmation™ I Signature Confirmation Restricted Delivery
PS Form 3811, July 2015 PSN 7530-02-000-9053	Do	mestic Return Receipt





First-Class Mail Postage & Fees Paid USPS Permit No. G-10

9590 9402 4741 8344 2096 42

United States Postal Service

Sender: Please print your name, address, and ZIP+4[®] in this box

NIEMUTH CONSULTING LLC % NYAL NIEMUTH 2149 E. BELMONT AVE PHOEMIX, AZ 85020

0-475449

USPS Tracking[®]

FAQs -

Track Another Package +

Track Packages Anytime, Anywhere

Get the free Informed Delivery® feature to receive automated notifications on your packages

Learn More

(https://reg.usps.com/xseli?app=UspsTools&ref=t omep

Tracking Number: 70180680000220473446

Remove

Your item has been delivered to the original sender at 1:25 pm on November 12, 2019 in GILBERT, AZ 85234.

Delivered

November 12, 2019 at 1:25 pm Delivered, To Original Sender GILBERT, AZ 85234

Get Updates

Text & Email Updates

Tracking History

November 12, 2019, 1:25 pm Delivered, To Original Sender GILBERT, AZ 85234 Your item has been delivered to the original sender at 1:25 pm on November 12, 2019 in GILBERT, AZ 85234.

November 9, 2019, 1:48 pm Vacant GILBERT, AZ 85234

November 9, 2019, 9:47 am Vacant GILBERT, AZ 85234

November 9, 2019, 3:44 am Arrived at Unit GILBERT, AZ 85233

November 9, 2019, 2:29 am Arrived at USPS Facility GILBERT, AZ 85233

November 9, 2019, 1:52 am Departed USPS Regional Facility PHOENIX AZ DISTRIBUTION CENTER ANNEX

November 8, 2019, 9:52 pm Arrived at USPS Regional Facility PHOENIX AZ DISTRIBUTION CENTER ANNEX

November 8, 2019, 3:36 pm Arrived at USPS Facility PHOENIX, AZ 85032

Product Information

TOWNSHIP 5 SOUTH RANGE 5 EAST OF THE GILA AND SALT RIVER MERIDIAN, ARIZONA

PINAL COUNTY

			LONER SONORAN FIE	LD Grace					
T 4S T 140.71									
3 40.83 6		5	4	3		2		1	
3 40.92 5 40.00									
16 40.00	40.00 12 40.00 4 40.00 3 40.00	8	. 9 40.00 T2 40.00 T1 40.00	4 40.00 3 40.00 2 40.00 1 40.00 4 40.00 3 40.00			11 EO 1549 Well Phina d 0.00 12 40.00 11 40.00 4 40.00 13 40.00		e Ind Res
10 40.00 113 40.00 114	40.00 13 40.00 5 40.00 6 40.00		19.66 10 19.52 9 19.20			5 40.00 6 40.00 7 40.00	2 9 18.47 12 18		9 18.00
2 39.30 2 39.30 £ 99 0/C 3 99.41 18	1087021 6/E 17 -	FFOX OBJSO70 SX Motiver All Min	12 39.83 11 39.80 4 39.	15 3 40.28 12 40.6	2 11 40.95 4 41.17	14	97.45 4 41.53 IS	41.57 2 41.63 1 4 - 1 5 4 AP 05 23	15.14
4 39.43 - 1039777 1070 0,707 0,707	959 1055187 As Man U/C	56 2/	24/1912	12 40.3	- 15 13 1 40.08 4 39.0	9304	39.39 4 40.54	1	39.93
3 39.99 3 39.99 3 39.99	1037036 U/C 20 -	1070899 D/C AS Wo	21	22-	6 4 40.75	2-89-0012 /C 23-	5 40.90	24	-
# 40.21 — \$ 500 0/C 0/C 0/C	5233 1178303 c 0/c	1112487 U/C		1084701 1 0/C 1	1070899 7/C Ali Min	900512 0/C	(2	21393 99975 	6
2 40.42 - 300502 35.5 3 40.49 30	3283 847340 5 0/C 29 -	969788 855915 O/C O/C	968265 28	873799 0/c 27	915203 D/C	26		25	
319326 944 0,75 0,75 0,75	1161943 0/20 PHX 086523 100'	865735 0/C	671830 0/C	886206 0/C	1160590 0/c	989782 98978 0/C 0/C	3 1043 0/C	830 94497 0/C	7
3 40.22	55.2 0,0 32	1020552 10045	in Min	1022826 0/2: 34		35		36	
T 5S 915177 904	1881 844554 - 0,7C	500	1236 C	838271 D/C	R 17 D/C	104548 D/C	,	SG 2/14/1912	

SCALE in chains
10 5 0 10 20 30 60

STATUS OF PUBLIC DOMAIN LAND AND MINERAL TITLES

ESURVEY			ORIGINA	AL SURVEY
TRACT NO	T	R	SEC	SUBDIVISION
	-	-	-	
	_	-	-	
	-			
	_	_	1	
		-	-	

	FOR ORDERS AFFECTING DISPOSAL OR USE OF UNIDENTIFIED LANDS WITHDRAWN FOR CLASSIFICATION,
	MINERALS, WATER AND/OR OTHER PUBLIC PURPOSES,
	REFER TO INDEX OF MISCELLANEOUS DOCUMENTS.
	10.100
۰	
۰	
۰	
,	
,	
,	

CURRENT TO	LT	GSR	Mer
3-2-2017	ACAD	T	5 S

R 4E R 5E

T 65

WALKNESS STATEMENT
This plot is the Bureau's Record of Tible, and should only se a prophile display of the teamhib) survey detyled only se a prophile display of the teamhib) survey detyled hereign display of the teamhib) survey detyled hereign display only affected by lateral movements of rivers or other bod Refer to the adoptated surveys for official survey.

Date and Time Run:

11/7/2019 10:07:48 AM

Page 1 of @{numberOfPages}

DEPARTMENT OF THE INTERIOR **BUREAU OF LAND MANAGEMENT**

Case Recordation

Geographic Report with Land

Admin State:

AZ

Geo State:

AZ

Serial Number: AZA 012330

Total Case Acres: 1,359.400

Casetype Case Disp Mer Twp Rng Sec Sur Type Sur Nr Suf Subdivision Pending Action

311111 CLOSED 14 0050S 0050E 033 ALIQ

N2;

Admin State:

AZ

Geo State:

AZ

Serial Number: AZA 027531

Total Case Acres: 1.000

Casetype Case Disp Mer Twp Rng Sec Sur Type Sur Nr Suf Subdivision Pending Action

380913 CLOSED 14 0050S 0050E 033 FF

PART;

NO WARRANTY IS MADE BY BLM FOR USE OF THE DATA FOR **PURPOSES NOT INTENDED BY BLM** Page 7

TOWNSHIP 05 SOUTH RANGE 05 EAST OF THE GILA & SALT RIVER MERIDIAN, ARIZONA

					*******							JBD		SION				Acres	Kind of Entry or Purpose	Serial Number or Order Number		Remarks
Cs	- 1	NE 1	14	T	NW	1/4	T	S	SW 1	1/4			SE	1/4		Lots	Other Description					
	NE N	W S	W S	NE	NW	SW	_	_	_	$\overline{}$	_	NE	NW	SW	SE	For orders affecting	ng disposal or use of unidentified la	nds withdrawn for o	lassification, minerals, water, and/or other	r public purposes, and Ind		
25								Х	Х	Х	Х							160.00	HE	PHX-059834	6/24/1926	REL 5/10/1927;
21	Х	X	х															160.00	ASRHE	PHX-058251	7/2/1926	REL 12/21/1929;
20								Х	Х	Х	Х											
1		T	T	Т			П	х	х	Х	Х							320.00	ASRHE	PHX-058448	7/2/1926	REL 3/30/1927;
2			\top	Х	Х	х	Х	\neg			\neg	\neg						160.00	ASRHE	PHX-058561	7/2/1926	CANC 2/9/1932;
9		\top	\top	\top			\neg	х	x	х	Х	х	х	х	Х			320.00	HE	PHX-060258	10/30/1926	PART REL; REL 12/23/1927;
3	\top	\top	_	X	х	х	Х	х	х	х	х	\neg						320.00	PATENT / HE	989782	11/29/1926	
3	х	X :	x x	1			\forall		1	\forall	\top	х	X	х	х			320.00	PATENT / HE	989783	11/29/1926	
1									1	_	T						ALL SECS 2, 16, 32, 36;		STATE GRANT	ACT OF CONGRESS	1/25/1927	EXTENDS ACT OF 6/20/1910 TO MINERAL LANDS; SUBJECT TO PRIOR RIGHTS;
				X	Х	х	X	T		\exists								160.00	HE '	PHX-060943	3/3/1927	REL 1/9/1929;
							\neg	\neg	\top	7		х	х	х	Х			160.00	PATENT / HE	999756	4/8/1927	
7	\top	\top	\top	T	П		\forall	\top	1	7		\rightarrow	-	х	-							
	_	\top	_	\top	П	\neg	\forall	х	x	х	х	\forall	7					320.00	HE	PHX-061106	4/9/1927	CANC 3/8/1932;
7	\top	\top	\top	T			\top	х	х	х	х	\forall						160.00	ASRHE	PHX-061107	4/9/1927	REL 4/11/1928;
2	\top	\top	\top	T	\Box	\neg	1	x	X	х	х	7			\neg			160.00	HE	PHX-061254	4/22/1927	REL 6/22/1932;
,		\top	\top	†	П	\exists	\forall	\top	\top	\neg	\top	х	х	х	Х	-		160.00	HE	PHX-061027	5/2/1927	PART REL; REL 10/26/1928;
5	\top	\top		×	х	Х	х	x	X	х	х	\forall						320.00	HE	PHX-061363	5/17/1927	PART REL; REL 7/24/1928;
2	х	x z	хх	†		1	+	†	+	7	\top	\forall	\neg	\exists	\exists			160.00	HE	PHX-061278	5/25/1927	CANC 3/10/1933;
-	_	_	x x	_	х	х	X	\top	1		\top	\dashv						320.00	PATENT / SRHE	1004241	6/20/1927	
1			\top	T	\Box			\top	\top	\top	\top	х	х	X	х			160.00	HE	PHX-061638	7/12/1927	CANC 1/20/1933;
1	\top	\top	\top	\top			1	Х	х	х	х	\neg			\exists			160.00	HE	PHX-061716	8/4/1927	PART REL; REL 2/20/1929;
1	X .	x >	x x	X	Х	х	х	\top	+	\top	\top	\forall		\neg				320.00	HE	PHX-060977	11/12/1927	REL 3/9/1929;
1	\top	\top	\top	T		\neg	\top	x	х	х	х		\forall	\exists				160.00	HE	PHX-062305	12/23/1927	REL 1/15/1929;
+	\top			T		1	7	х	x	x	х	х	x	х	х			320.00	HE	PHX-062715	4/13/1928	REL 12/23/1929;
1	1	+	+	T		\forall	+	X .	x	\rightarrow	-	+	7	1				160.00	HE	PHX-063010	9/26/1928	CANC 3/8/1932;
1	+	+	\top	\dagger	\Box	\forall	+		+	+	-	x	x	X	x							
+	х	x ,	κx	1	\Box	+	\top	1		1	1	\dagger	7					320.00	PATENT / HE	1020552	11/8/1928	
1		+		X	х	Х	х	1	\top	+	1	+	7	1	7			160.00	HE	PHX-064572	1/9/1929	REL 12/31/1929;
		+	+	1		1	+	X	x	x	x	+	+	1	1			160.00		PHX-064643	1/15/1929	CANC 5/21/1934;

The United States of America,

To all to whom these presents shall come, Greeting:

WHEREAS, a Certificate of the Register of the Land Office at Phoenix, Arizona,

has been deposited in the General Land Office, whereby it appears that, pursuant to the Act of Congress of May 20, 1862, "To Secure Homesteads to Actual Settlers on the Public Domain," and the acts supplemental thereto, the claim of John G. Pyeatt

has been established and duly consummated, in conformity to law, for the north half of Section thirty-three in Township five south of Range five east of the Gila and Salt River Meridian, Arisona, containing three hundred twenty acres,

according to the Official Plat of the Survey of the said Land, on file in the GENERAL LAND OFFICE:

NOW KNOW YE, That there is, therefore, granted by the UNITED STATES unto the said claimant the tract of Land above described; TO HAVE AND TO HOLD the said tract of Land, with the appurtenances thereof, unto the said clairnant and to the heirs and assigns of forever; subject to any vested and accrued water rights for mining, agricultural, manufacturing, or other purposes, and rights to ditches and reservoirs used in connection with such water rights, as may be recognized and acknowledged by the local customs, laws, and decisions of courts; and there is reserved from the lands hereby granted, a right of way thereon for ditches or canals constructed by the authority of the United States. Excepting and reserving, however, to the United States all the coal and other minerals in the lands so entered and patented, together with the right to prospect for, mine, and remove the same pursuant to the provisions and limitations of the Act of December 29, 1916 (39 Stat., 862).

IN TESTIMONY WHEREOF, I,

President of the United States of America, have caused these letters to be made

Patent, and the seal of the General Land Office to be hereunto affixed.

GIVEN under my hand, at the City of Washington, the TWENTIETH

(SEAL)

day of JUNE in the year of our Lord one thousand

nine hundred and TWENTY-SEVEN

and of the independence of the

United States the one hundred and

low Coolia

By the President:

Search Documents	Reference Cer	nter	Support				Shopping Cart			
arch Documents Patent Details		1								
ssion Nr: 1004241 Document Type:	Serial Patent State: Arizona	Issue Date:	6/20/1927 Can e	elled: No						
itent Details Patent Imag	e Related Documer	nts					Printer Friendly			
mes On Document	Miscellaneous Inf	formation	ı							
PYEATT, JOHN G	Land Office:	Phoenix								
	US Reservations:	US Reservations: Yes								
	Mineral Reservations:	Yes								
	Tribe:	***								
	Militia:	***		The state of the s						
	State In Favor Of:									
	Authority:	the management of the state of								
itary Rank:	General Remarks:	***	Maria I was an in terms of the				The second and a land become a second			
the first term and deposition of the last terms.										
ocument Numbers	Survey Informati	on								
cument Nr: 053522	Total Acres:	320.00			eren i e Georgia					
sc. Doc. Nr: 0	Survey Date:	***								
M Serial Nr: AZPHX 0053522	Geographic Name:	No.								
lian Allot. Nr: al Entry. Nr:	Metes/Bounds:	No								
and Descriptions						0.00 to				
		p - Rng	Aliquot	1	Section	Survey#	County			
AZ Gila-Salt River	005	p - Rng S - 005E	Aliquot	s !	Section 33	Survey #	County Pinal			
ap State Mer	005			S .		Survey#				
ap State Mer AZ Gila-Salt River	005			S .		Survey #				
ap State Mer AZ Gila-Salt River	005			Anishimator		Survey #				
ap State Mer AZ Gila-Salt River	005			. Additional and		Survey #				
ap State Mer AZ Gila-Salt River	005			Management of the second of th		Survey #				
ap State Mer AZ Gila-Salt River	005			A Addition Assessed		Survey #				
ap State Mer AZ Gila-Salt River	005			A A A A A A A A A A A A A A A A A A A		Survey #				
AZ Gila-Salt River	005			A A A A A A A A A A A A A A A A A A A		Survey #				
AZ Gila-Salt River	005			A A A A A A A A A A A A A A A A A A A		Survey #				
ap State Mer AZ Gila-Salt River	005 S RESERVED TO US	S - 005E	N/2	Acceptance of the second		Survey #				
ap State Mer AZ Gila-Salt River	005 S RESERVED TO US	S - 005E		Acceptance of the second		Survey #				
AZ Gila-Salt River	005 S RESERVED TO US	S - 005E	N/2	Acceptance of the second		Survey #				
AZ Gila-Salt River	005 S RESERVED TO US	S - 005E	N/2	Acceptance of the second		Survey #				
AZ Gila-Salt River	005 S RESERVED TO US	S - 005E	N/2	Acceptance of the second		Survey #				
AZ Gila-Salt River	005 S RESERVED TO US	S - 005E	N/2	Acceptance of the second		Survey #				
AZ Gila-Salt River	005 S RESERVED TO US	S - 005E	N/2	Acceptance of the second		Survey #				
AZ Gila-Salt River	005 S RESERVED TO US	S - 005E	N/2	Acceptance of the second		Survey #				
AZ Gila-Salt River	005 S RESERVED TO US	S - 005E	N/2	Acceptance of the second		Survey #				

POWER OF ATTORNEY

IMPORTANT INFORMATION

This Power of Attorney authorizes another person (your Agent) to make decisions concerning your property for you (the Principal). Your Agent will be able to make decisions and act with respect to your property (including your money) whether or not you are able to act for yourself. The meaning of authority over subjects listed on this form is explained in the Uniform Power of Attorney Act.

This Power of Attorney does not authorize the Agent to make healthcare decisions for you.

You should select someone you trust to serve as your Agent. Unless you specify otherwise, generally the Agent's authority will continue until you die or revoke the Power of Attorney, or the Agent resigns or is unable to act for you.

Your Agent is entitled to reasonable compensation unless you state otherwise in the Special Instructions.

This form provides for designation of one Agent. If you wish to name more than one Agent, you may name a Co-Agent in the Special Instructions. Co-Agents are not required to act together unless you include that requirement in the Special Instructions.

If your Agent is unable or unwilling to act for you, your Power of Attorney will end unless you have named a Successor Agent. You may also name a second Successor Agent.

This Power of Attorney becomes effective immediately unless you state otherwise in the Special Instructions.

If you have questions about the Power of Attorney or the authority you are granting to your Agent, you should seek legal advice before signing this form.

your Agent, you should seek legal advice before signing this form.

1. APPOINTMENT OF MY AGENT. I, Ian P McMullan (hereinafter referred to

"Principal"), hereby execute this Power of Attorney appointing the following mamed individual as my "Agent" (also known as Attorney-in-Fact):

Name: Nyal Niemuth

Address: 2149 East Belmont

Phoenix, Arizona 85020 Phone Number: 6022660244

- 2. EFFECTIVENESS. This Power of Attorney shall be effective starting when I sign it. This Power of Attorney is not durable, and shall terminate or be void if I become incapacitated.
- 3. AGENT AS FIDUCIARY. I give my Agent the powers specified in this Power of Attorney with the understanding that they will be exercised for my benefit, on my behalf, and solely in a fiduciary capacity.
- 4. GENERAL AUTHORITY TO ACT. Except where specifically limited herein, I hereby grant my Agent, including any Successors or Co-Agents, the general authority to act on my behalf in the following subjects: (INITIAL ALL POWERS THAT APPLY)

	behalf	in the following subjects: (INITIAL ALL POWERS THAT APPL	Y)		
	a. <u>I</u>	Real property			
	b	Commodities and options			
	c	Operation of entity or business			
5.	specifi	IFIC ACTS AUTHORIZED. In addition to the general powers a cally authorize my Agent to perform the following acts: (INITIA APPLY)			
	exe	After-Acquired Property. The powers granted to my Agent in ercisable equally with respect to interests in property I own when ecuted and after-acquired property interests, wherever the property either or not the powers are exercised or the Power of Attorney me state.	this in	nstrum located	nent is
		Designate Rights of Survivorship. The power to create or aments of survivorship.	nd des	ignati	ons of
	c. Be	Designate Beneficiaries. The power to create or amend neficiaries.	i desi	gnatio	ns of
	d. exc	Delegate Powers. The power to delegate or otherwise authorize ercise the powers delegated to the Agent under this instrument.	anoth	er per	son to
	e. of	Waive Principal's Rights. The power to waive Principal's right a joint and survivor annuity, including a survivor benefit under a ret			
	f. de	Exercise Fiduciary Powers. The power to exercise fiducial legated by Principal.	EXX. ARIZONA	暖 13 P 2: 12	RECEIVED VESTATE OFFICE

Refuse Property Interests. The power to disclaim, refuse, or release an interest in property or a power of appointment. Gifts to Agent. Notwithstanding any other provision in this Power of Attorney, my Agent may make gifts in amounts not to exceed the annual federal gift tax exclusion to him or herself but only if my Agent is in need of funds to meet the reasonable expenses of the following: support in accordance with my Agent's accustomed manner of living; medical, dental, hospital, and nursing services, and other costs relating to the health care of my Agent; and my Agent's education. Nominating a Conservator. If proceedings are initiated for the appointment of a Conservator of my person or my estate or both, I authorize my Agent to nominate whomever he or she believes is appropriate as Conservator of my person or my estate or both, including appointing him or herself. I authorize my Agent to waive the requirement of a bond for any person appointed, if he or she believes a waiver is appropriate. Restrictions on Property Management Powers. Notwithstanding any other provision in this instrument, my Agent does not have any of the following powers related to property management: to use my property to discharge the legal obligations of my Agent, including but not limited to the support of the dependents of my Agent, except for those dependents to whom I also, along with my Agent, owe a duty of support; to exercise any incident of ownership over any insurance policy that I own and that insures the life of my Agent; or to exercise powers of a trustee under an irrevocable trust of which my Agent is the settler and of which I am a trustee. Beneficial Use. If my Agent is not my ancestor, descendant, or spouse, my Agent MAY use my property to Agent's own beniefit and/or for supporting someone to whom the Agent owes a support obligation. 6. AMPLIFYING POWERS a. Compensation i. My Agent will be entitled to reasonable compensation for services rendered as Agent under this Power of Attorney. Factors that should be considered in determining the amount of compensation are as follows: A. The time expended by my Agent B. The value of the property over which my Agent exercises control PHOENIX, ARIZONI mainagement C. The complexity of the transactions entered into by my Agent

- ii. My Agent may pay the compensation from my assets once each week, and must keep records of the services performed, the time spent in performing them, and the date and amount of each payment.
- b. Reimbursement for Costs and Expenses. My Agent will be entitled to reimbursement from my property for expenditures properly made in performing the services conferred by me in this instrument. My Agent must keep records of any such expenditures and reimbursements.
- c. Reliance by Third Parties. To induce third parties to rely on the provisions of this instrument, I, for myself and on behalf of my heirs, successors, and assigns, hereby waive any privilege that may attach to information requested by my Agent in the exercise of any of the powers described in this instrument. Moreover, on behalf of my heirs, successors, and assigns, I hereby agree to hold harmless any third party who acts in reliance on this power for damages or liability incurred as a result of that reliance.
- d. Ratification. I ratify and confirm all that my Agent does or causes to be done under the authority granted in this instrument. All contracts, promissory notes, checks, or other bills of exchange, drafts, other obligations, stock powers, instruments, and other documents signed, endorsed, drawn, accepted, made, executed, or delivered by my Agent will bind me, my estate, my heirs, successors, and assigns.
- e. Exculpation of Agent. My Agent will not be liable to me or any of my successors in interest for any action taken or not taken in good faith, but will be liable for any willful misconduct or gross negligence.
- f. Revocation and Amendment. I retain the right to revoke or amend this Power of Attorney and to substitute other agents in place of my Agent. Amendments to this Power of Attorney must be made in writing by me personally. They must be attached to the original of this document and, if the original is recorded, must be recorded in the same county or counties as the original, although failure to record any amendment will not alter its affect.

7. GENERAL PROVISIONS

- a. Signature of Agent. My Agent must use the following form when signing on my behalf pursuant to this Power of Attorney: [Principal] by [Agent], his or her Agent.
- b. Severability. If any of the provisions of this instrument are found to be reason, that invalidity will not affect any of the other provisions of this power and invalid provisions will be wholly disregarded.
- c. Governing Law. This Agreement shall be governed, construed, and enforced accordance with the laws of the State of Arizona, without regard to its conflict of laws rules.

d. Reliance on This Power of Attorney. Any person, including my Agent, may act in reliance upon the validity of this Power of Attorney or a copy of it unless that person knows it has terminated or is no longer valid.

This Power of Attorney is executed by me on 12 13 2019, in Arizona.

Name: Ian P McMullan

Signature: 1 Q P

SSN or TIN:

Address: 6909 W Ray Road 15-123

Chandler, Arizona 85226

Phone Number: 7753974125

BLM AZ STATE OFFICE

NOTARY ACKNOWLEDGMENT

State of Arizona

the ged the the
2

PHOENIX. ARIZONA

STATEMENT OF WITNESS

I declare under penalty of perjury 1) that the individual who signed or acknowledged this Power of Attorney is personally known to me, or that the individual's identity was proven to me by convincing evidence; 2) that the individual signed or acknowledged this Power of Attorney in my presence; 3) that the individual appears to be of sound mind and under no duress, fraud, or undue influence; and 4) that I am not a person appointed as Agent by this Power of Attorney.

Name: Travis M. Snider	
Signature: 755	Dated: 12/13/19
SECOND WITNESS	
Name:	
Signature:	Dated:

FIRST WITNESS

PHOENIX. ARIZONA

BLM AZ STATE OFFICE

NOTICE TO PERSON ACCEPTING THE APPOINTMENT AS ATTORNEY-IN-FACT

By acting or agreeing to act as Agent (also known as Attorney-in-Fact) under this Power of Attorney, you assume the fiduciary and other legal responsibilities of an agent. These responsibilities include the following:

- 1. The legal duty to act solely in the interest of Principal and to avoid conflicts of interest
- 2. The legal duty to keep Principal's property separate and distinct from any other property owned or controlled by you

You may not transfer Principal's property to yourself without full and adequate consideration or accept a gift of Principal's property unless this Power of Attorney specifically authorizes you to transfer property to yourself or accept a gift of Principal's property. If you transfer Principal's property to yourself without specific authorization in the Power of Attorney, you may be prosecuted for fraud and/or embezzlement. If Principal is 65 years of age or older at the time that the property is transferred to you without authority, you may also be prosecuted for elder abuse. In addition to criminal prosecution, you may also be sued in civil court.

You must stop acting on behalf of Principal if you learn of any event that terminates this Power of Attorney or your authority under this Power of Attorney; for example, the death of Principal; Principal's revocation of this Power of Attorney or your authority; or, if you are married to Principal, a legal action is filed with a court to end your marriage, or for your legal separation, unless the Special Instructions in this Power of Attorney state that such an action will not terminate your authority.

If there is anything about this document or your duties that you do not understand, you should seek legal advice.

I have read the foregoing notice and I understand the legal and fiduciary duties that I assume by acting or agreeing to act as Agent (Attorney-in-Fact) under the terms of this Power of Attorney

ACCEPTANCE BY AGENT

Name: Nyal Niemuth

Signature:

Dated: 12/13/2019

Instructions for Your Power of Attorney

In our power of attorney, you, the "Principal," will specify what powers your "Agent" (a.k.a. your Attorney-in-Fact) has. You can give your Agent decision-making authority over almost any of your affairs, and our power of attorney form gives you complete flexibility in tailoring the document to your specific needs.

Note, however, that some powers cannot legally be delegated to your Agent, including the powers to make, amend, or revoke your will; to change insurance beneficiaries; and to vote in a public election.

A general power of attorney terminates when you die or become incapacitated. However, a durable power of attorney allows your Agent to act for you even when you become incapacitated. "Incapacitated" means that you are no longer able to understand and evaluate information in order to make competent decisions regarding your affairs, usually due to physical or mental impairment. A durable power of attorney continues until you die or revoke your Agent's powers.

An Agent can be a friend, family member, business partner, or anyone else you trust. Your Agent will also be entitled to receive reasonable compensation for the work they perform unless you specify otherwise.

How to Execute Your Document

To make your power of attorney legally binding, you need to sign the document in the presence of the appropriate witnesses. Use the list below to locate your state's witnessing requirements. Because financial institutions and other entities often require it to be notarized, we recommend that you use a notary even if your state does not require it. Make sure any witnesses you use are not appointed as Agents in the instrument, related to the Principal by blood, or beneficiaries of the Principal's estate.

You do not have to record a power of attorney to make it legally binding. However, if you are giving your Agent the power to handle real estate transactions for you and it is likely your Agent will use this power on your behalf in the future, it is best to go ahead and record the dominent for a small fee (usually \$20-\$30).

Remember, you can revoke or amend your power of attorney at any time after it goe into effect.

Witnessing Requirements

In However, it is best (and we recommend) to have two disinterested witnesses AND a notary sign your power of attorney. This will help verify the authenticity of the document should there ever be a question.

BLM AZ STATE OFFICE

BLM AZ STATE OFFICE

JIII DEC 13 P 2:12
PHOENIX. ARIZONA

ATIN. PAULINE BROWN

MINING CLAIM STATUS REPORT - Assessment Year 2020

**************************************	AL ADJUDICATION************************************
Printed Name of Claimant	Signature of Claimant
[] Claimant acknowledges that portions of the followin	g claim(s) site(s) may be void or voidable.
One envelope says Apr. 10	4, the other says Apr. 15th?
	D[] PVT MINERALS[] WITHDRAWN LANDS[] \propto
Open to Entry On	_ N/A []
SPLIT ESTATE: N/A [] SX [] PX [] O	THER [] f located on SHRA Land? Yes [] No []
T R BLM [] FOREST SERVICE [] WILDERNESS AREA []	SUBJ TO PL 359: Yes [] No []
LEGAL DESCRIPTION: T 55 R 5F	SEC 27, 28 33, 34 SEC SEC
DOCUMENTS RECEIVED VIA: Over-the-Counter []	Mail [Yes No []
NUMBER OF LOCATORS:	TOTAL \$ 4,050
TOTAL ACREAGE: Per Claim (Placer Only)	Other Fees \$
TUNNEL SITE	SUBTOTAL \$
MILL SITE	Add'l Maint Fee for Assoc Placer = \$
ASSOCIATION PLACER	Location Fee @ $$40 = $$ Maintenance Fee @ $$165 = $$
LODE	Processing Fee @ \$20 = \$ 360
NUMBER OF CLAIMS & TYPE:	CHARGES:
LEAD SERIAL NUMBER: AMC 45983	8 thru AMC 459855
Data Entered: 64/29 /2020	GEO Checked By: 09/29/2020



Return to: Cactus 110 LLC 850 W. Elliot Road, Suite 106 Tempe, AZ 85284

DATE/TIME:

04/08/2020 0944

FEE:

\$30.00

PAGES:

2

FEE NUMBER: 2020-033503

LOCATION NOTICE FOR LODE WINNING CLAIM		-		r
Amendment · BLM Serial #	BLM	9	AP	N D
NOTICE IS HEREBY GIVEN that the \$1	Date Stamp		_	48
lode mining claim has been located	Stamp		D	計畫
by Cactus 110 LLC whose current mailing		40	٩	7
address is 850 W. Elliot Road, Suite 106, Tempe, AZ 85284			CU CO	A

The general course of this claim is North - South and it is situated

in Pinal County, Arizona. This claim is 1500 feet in length and 600 feet in width.

20.66 Total Claim Acreage. This claim runs from the location monument on which this location notice is posted on the centerline of the claim approximately 20 feet in a North direction to the North end line and 1480 feet in a South direction to the South end line. This claim is marked by six monuments, one at each corner and one at the center of each end line of the claim.

The location monument on which this notice is posted is situated within Section 33, Township 5 South,

Range 5 East, Gila and Salt River Base and Meridian, Arizona and this claim encompasses portions of the following quarter section(s), section(s), Township(s) and Range(s) NE1/4 Sec. 33, and NW1/4 Sec. 34, T5S, R5E, Gila and Salt River Base and Meridian, Arizona.

The locality of this claim with reference to some natural object or permanent monument and additional information (if any) concerning its locality are as follows The northwest corner of the claim is 1150 feet south and 4800 feet east from the northwest section corner of section 33, T5S, R5E, GSRM.

The claim is being located in compliance with 43 CFR 3838 locating claims on SHRA lands and associated Notice of Intent to Locate (NOITL) AZA 37933.

DATED AND POSTED on the ground this January, 17 2020.

__LOCATOR(s) X_AGENT

Print Name(s) Douglas R. Bowden

Signature(s)

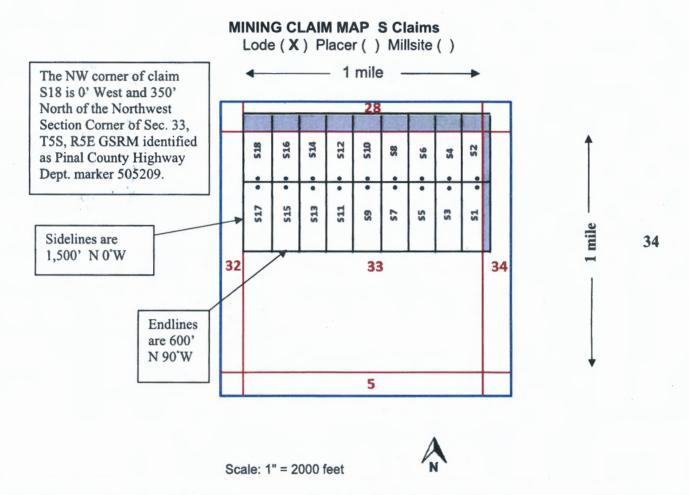
De Houden

This form is available from the Arizona Geological Survey and may be reproduced.

Form MCF100 Revised July 2014



MC 459838



- 1. The above map depicts the **S1** mining claim, which is located in Section (s) **33 and 34,** Township **5 South**, Range **5 East**, Gila and Salt River Base and Meridian, **Pinal** County, Arizona. Total claim acreage is **20.66.**
- 2. The type of corner, end center and location monuments used are as follows: 1.5" x 1.5" x 5' wood posts with metal tags.
- 3. The bearings and distances in degrees and feet between claim corners and to a public land survey monument are as depicted on the map.
- 4. All claims are 1,500' in length and 600' in width. Location monuments are located on the center line of the claim.
- 5. Minerals rights in Sections 27, 28 and 34 (overlaps shaded gray on map above) are excluded from the claim locations due to the minerals not being locatable.

Form MCF100a
Revised July 2014
Rev Survey and may be reproduced.

This form is available from the Arizona Geology Survey and may be reproduced.



_0



Return to: Cactus 110 LLC 850 W. Elliot Road, Suite 106 Tempe, AZ 85284



DATE/TIME:

04/08/2020 0944

FEE:

\$30.00

PAGES:

2

FEE NUMBER:

2020-033504

LOCATION NOTICE FOR LODE MINING CLAIM		73 20 27
☐ Amendment BLM Serial #	DIM	
NOTICE IS HEREBY GIVEN that the \$2	BLM Date Stamp	7 S. C.
lode mining claim has been located	Stamp	
by Cactus 110 LLC whose current mailing		A 9
address is 850 W. Elliot Road, Suite 106, Tempe, AZ 85284		9 5

The general course of this claim is North - South and it is situated in Pinal County, Arizona. This claim is 1500 feet in length and 600 feet in width.

20.66 Total Claim Acreage. This claim runs from the location monument on which this location notice is posted on the centerline of the claim approximately 20 feet in a South direction to the South end line and 1480 feet in a North direction to the North end line. This claim is marked by six monuments, one at each corner and one at the center of each end line of the claim. The location monument on which this notice is posted is situated within Section 33, Township 5 South,

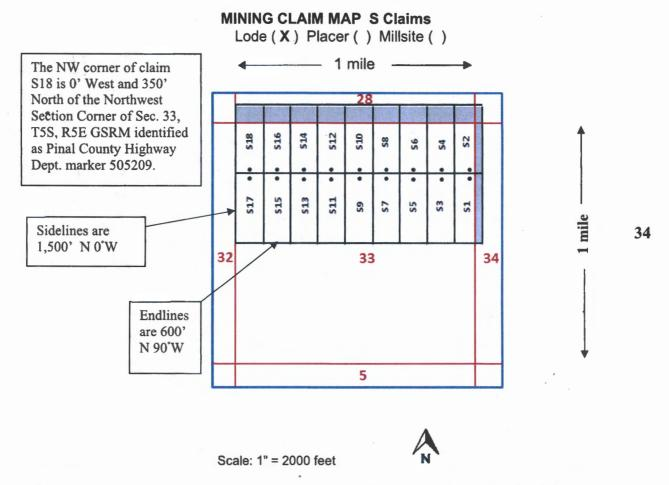
Range 5 East, Gila and Salt River Base and Meridian, Arizona and this claim encompasses portions of the following quarter section(s), section(s), Township(s) and Range(s) SW1/4 Sec. 27, SE1/4 Sec. 28, NE1/4 Sec. 33, and NW1/4 Sec. 34, T5S, R5E, Gila and Salt River Base and Meridian, Arizona.

The locality of this claim with reference to some natural object or permanent monument and additional information (if any) concerning its locality are as follows The northwest corner of the claim is 350 feet north and 4800 feet east from the northwest section corner of section 33, T5S, R5E, GSRM.

The claim is being located in compliance with 43 CFR 3838 locating claims on SHRA lands and associated Notice of Intent to Locate (NOITL) AZA 37933.

DATED AND POSTED on the ground this January, 17 2020.
LOCATOR(s) X AGENT
Print Name(s) Douglas R. Bowden Signature(s)
Signature(s)

Form MCF100 Revised July 2014



- 1. The above map depicts the S2 mining claim, which is located in Section (s) 27, 28, 33 and 34, Township 5 South, Range 5 East, Gila and Salt River Base and Meridian, Pinal County, Arizona. Total claim acreage is 20.66.
- 2. The type of corner, end center and location monuments used are as follows: 1.5" x 1.5" x 5' wood posts with metal tags.
- 3. The bearings and distances in degrees and feet between claim corners and to a public land survey monument are as depicted on the map.
- 4. All claims are 1,500' in length and 600' in width. Location monuments are located on the center line of the claim.
- Minerals rights in Sections 27, 28 and 34 (overlaps shaded gray on map above) are excluded from the claim locations due to the minerals not being locatable.



CO



Return to: Cactus 110 LLC 850 W. Elliot Road, Suite 106 Tempe, AZ 85284



DATE/TIME:

04/08/2020 0944

FEE:

\$30.00

2

PAGES: FEE NUMBER:

2020-033505

LOCATION NOTICE FOR LODE MINING CLAIM		70 2	2
☐ Amendment BLM Serial #			E
NOTICE IS HEREBY GIVEN that the S3	BLM Date Stamp	PR PR	
lode mining claim has been located	Stamp	\$ 5	
by Cactus 110 LLC whose current mailing			
address is 850 W. Elliot Road, Suite 106, Tempe, AZ 85284		. •	3
	1		3

The general course of this claim is **North - South** and it is situated

in Pinal County, Arizona. This claim is 1500 feet in length and 600 feet in width.

20.66 Total Claim Acreage. This claim runs from the location monument on which this location notice is posted on the centerline of the claim approximately 20 feet in a North direction to the North end line and 1480 feet in a South direction to the South end line. This claim is marked by six monuments, one at each corner and one at the center of each end line of the claim.

The location monument on which this notice is posted is situated within Section 33, Township 5 South,

Range 5 East, Gila and Salt River Base and Meridian, Arizona and this claim encompasses portions of the following quarter section(s), section(s), Township(s) and Range(s) NE1/4 Sec. 33, T5S, R5E, Gila and Salt River Base and Meridian, Arizona.

The locality of this claim with reference to some natural object or permanent monument and additional information (if any) concerning its locality are as follows The northwest corner of the claim is 1150 feet south and 4200 feet east from the northwest section corner of section 33, T5S, R5E, GSRM.

The claim is being located in compliance with 43 CFR 3838 locating claims on SHRA lands and associated Notice of Intent to Locate (NOITL) AZA 37933.

DATED AND POSTED on the ground this **January**, 17, 2020.

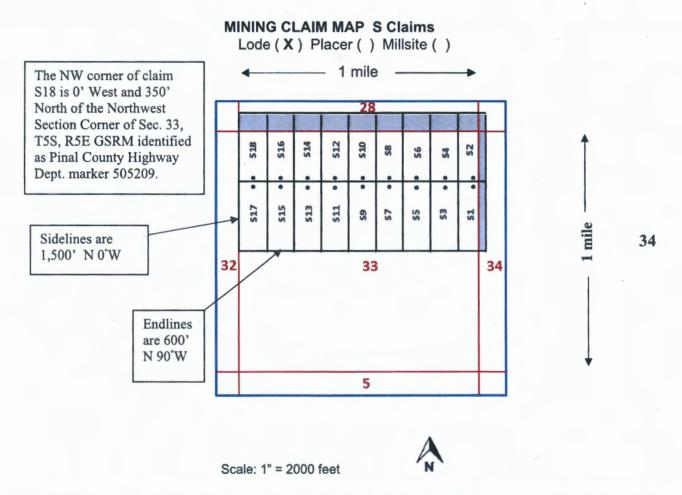
LOCATOR(s) X AGENT

Print Name(s) Douglas R. Bowden

Signature(s)

De Houden

Form MCF100 Revised July 2014



- The above map depicts the S3 mining claim, which is located in Section (s) 33, Township 5 South, Range 5
 East, Gila and Salt River Base and Meridian, Pinal County, Arizona. Total claim acreage is 20.66.
- 2. The type of corner, end center and location monuments used are as follows: 1.5" x 1.5" x 5' wood posts with metal tags.
- 3. The bearings and distances in degrees and feet between claim corners and to a public land survey monument are as depicted on the map.
- 4. All claims are 1,500' in length and 600' in width. Location monuments are located on the center line of the
- 5. Minerals rights in Sections 27, 28 and 34 (overlaps shaded gray on map above) are excluded from the claim locations due to the minerals not being locatable.

Form MCF100a Revised July 2014

This form is available from the Arizona Geology Survey and may be reproduced.



Return to: Cactus 110 LLC 850 W. Elliot Road, Suite 106 Tempe, AZ 85284

DATE/TIME:

04/08/2020 0944

FEE:

\$30.00

2

PAGES:

FEE NUMBER:

2020-033506

LOCATION NOTICE FOR LODE MINING CLAIM			202	
☐ Amendment BLM Serial #	BLM		AP	20 20 E
NOTICE IS HEREBY GIVEN that the \$4	Date	3		SE
lode mining claim has been located	Stamp	玉	J	三
by Cactus 110 LLC whose current mailing		S	-0	30
address is 850 W. Elliot Road, Suite 106, Tempe, AZ 85284		5	<u>س</u>	3

The general course of this claim is North - South and it is situated

in Pinal County, Arizona. This claim is 1500 feet in length and 600 feet in width.

20.66 Total Claim Acreage. This claim runs from the location monument on which this location notice is posted on the centerline of the claim approximately 20 feet in a South direction to the South end line and 1480 feet in a North direction to the North end line. This claim is marked by six monuments, one at each corner and one at the center of each end line of the claim.

The location monument on which this notice is posted is situated within Section 33, Township 5 South,

Range 5 East, Gila and Salt River Base and Meridian, Arizona and this claim encompasses portions of the following quarter section(s), section(s), Township(s) and Range(s) SE1/4 Sec. 28, NE1/4 Sec. 33, T5S, R5E, Gila and Salt River Base and Meridian, Arizona.

The locality of this claim with reference to some natural object or permanent monument and additional information (if any) concerning its locality are as follows The northwest corner of the claim is 350 feet north and 4200 feet east from the northwest section corner of section 33, T5S, R5E, GSRM,

The claim is being located in compliance with 43 CFR 3838 locating claims on SHRA lands and associated Notice of Intent to Locate (NOITL) AZA 37933.

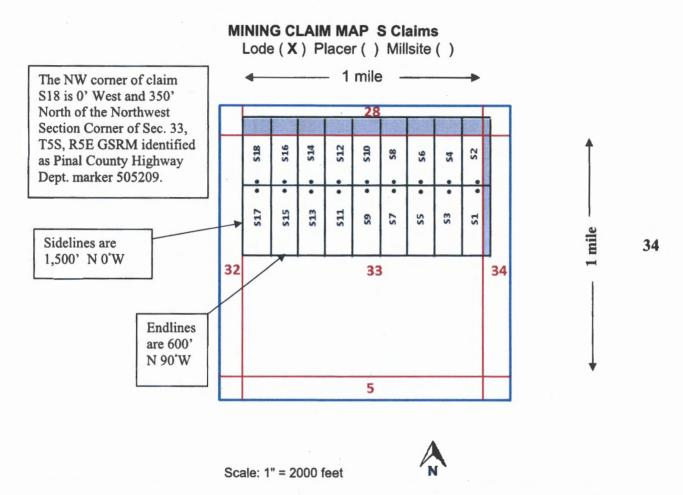
DATED AND POSTED on the ground this **January**, [7 2020. __LOCATOR(s) <u>X</u>AGENT

Print Name(s) Douglas R. Bowden

Signature(s)

2 RBuda

Form MCF100 Revised July 2014



- 1. The above map depicts the **S4** mining claim, which is located in Section (s) **28 and 33**, Township **5 South**, Range **5 East**, Gila and Salt River Base and Meridian, **Pinal** County, Arizona. Total claim acreage is **20.66**.
- 2. The type of corner, end center and location monuments used are as follows: 1.5" x 1.5" x 5' wood posts with metal tags.
- 3. The bearings and distances in degrees and feet between claim corners and to a public land survey monument are as depicted on the map.
- 4. All claims are 1,500' in length and 600' in width. Location monuments are located on the center line of the
- 5. Minerals rights in Sections 27, 28 and 34 (overlaps shaded gray on map above) are excluded from the claim locations due to the minerals not being locatable.

Form MCF100a Revised July 2014

This form is available from the Arizona Geology Survey and may be reproduced.



Return to: Cactus 110 LLC 850 W. Elliot Road, Suite 106 Tempe, AZ 85284

DATE/TIME:

04/08/2020 0944

FEE:

\$30.00

PAGES:

FEE NUMBER:

2020-033507

LOCATION NOTICE FOR LODE MINING CLAIM		70	202	12
☐ Amendment BLM Serial #	BLM	高	=	
NOTICE IS HEREBY GIVEN that the S5	Date	*	20	ST
lode mining claim has been located	Stamp	10		
by Cactus 110 LLC whose current mailing	•		0	30
address is 850 W. Elliot Road, Suite 106, Tempe, AZ 85284			چ پ	

The general course of this claim is North - South and it is situated

in Pinal County, Arizona. This claim is 1500 feet in length and 600 feet in width.

20.66 Total Claim Acreage. This claim runs from the location monument on which this location notice is posted on the centerline of the claim approximately 20 feet in a North direction to the North end line and 1480 feet in a South direction to the South end line. This claim is marked by six monuments, one at each corner and one at the center of each end line of the claim.

The location monument on which this notice is posted is situated within Section 33, Township 5 South,

Range **5 East**, Gila and Salt River Base and Meridian, Arizona and this claim encompasses portions of the following quarter section(s), section(s), Township(s) and Range(s) **NE1/4 Sec. 33, T5S, R5E**, Gila and Salt River Base and Meridian, Arizona.

The locality of this claim with reference to some natural object or permanent monument and additional information (if any) concerning its locality are as follows The northwest corner of the claim is 1150 feet south and 3600 feet east from the northwest section corner of section 33, T5S, R5E, GSRM.

The claim is being located in compliance with 43 CFR 3838 locating claims on SHRA lands and associated Notice of Intent to Locate (NOITL) AZA 37933.

DATED AND POSTED on the ground this January, (7 2020.

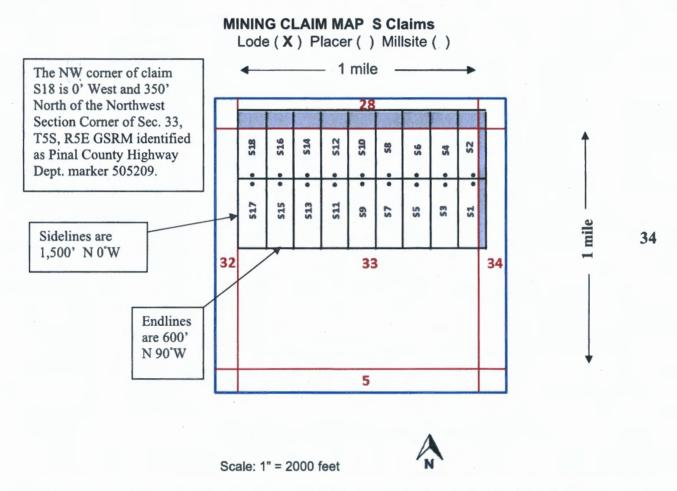
__LOCATOR(s) X_AGENT

Print Name(s) Douglas R. Bowden

Signature(s)

Reside

Form MCF100 Revised July 2014



- 1. The above map depicts the **S5** mining claim, which is located in Section (s) **33**, Township **5 South**, Range **5 East**, Gila and Salt River Base and Meridian, **Pinal** County, Arizona. Total claim acreage is **20.66**.
- 2. The type of corner, end center and location monuments used are as follows: 1.5" x 1.5" x 5' wood posts with metal tags.
- 3. The bearings and distances in degrees and feet between claim corners and to a public land survey monument are as depicted on the map.
- 4. All claims are 1,500' in length and 600' in width. Location monuments are located on the center line of the
- 5. Minerals rights in Sections 27, 28 and 34 (overlaps shaded gray on map above) are excluded from the claim locations due to the minerals not being locatable.







DATE/TIME:

04/08/2020 0944

FEE:

\$30.00

PAGES:

FEE NUMBER:

2 2020-033508

LOCATION NOTICE FOR LODE MINING CLAIM Amendment BLM Serial # NOTICE IS HEREBY GIVEN that the S6 lode mining claim has been located	BLM Date Stamp	PINOCALX /	7020 APR 17	RECENTATION AND STATEMENT OF THE PROPERTY OF T
by Cactus 110 LLC whose current mailing			D	9
address is 850 W. Elliot Road, Suite 106, Tempe, AZ 85284		\$	<u>~</u>	Š

The general course of this claim is North - South and it is situated in Pinal County, Arizona. This claim is 1500 feet in length and 600 feet in width.

20.66 Total Claim Acreage. This claim runs from the location monument on which this location notice is posted on the centerline of the claim approximately 20 feet in a South direction to the South end line and 1480 feet in a North direction to the North end line. This claim is marked by six monuments, one at each corner and one at the center of each end line of the claim.

The location monument on which this notice is posted is situated within Section 33, Township 5 South,

Range 5 East, Gila and Salt River Base and Meridian, Arizona and this claim encompasses portions of the following quarter section(s), section(s), Township(s) and Range(s) SE1/4 Sec. 28, NE1/4 Sec. 33, T5S, R5E, Gila and Salt River Base and Meridian, Arizona.

The locality of this claim with reference to some natural object or permanent monument and additional information (if any) concerning its locality are as follows The northwest corner of the claim is 350 feet north and 3600 feet east from the northwest section corner of section 33, T5S, R5E, GSRM.

The claim is being located in compliance with 43 CFR 3838 locating claims on SHRA lands and associated Notice of Intent to Locate (NOITL) AZA 37933.

DATED AND POSTED on the ground this January, 17

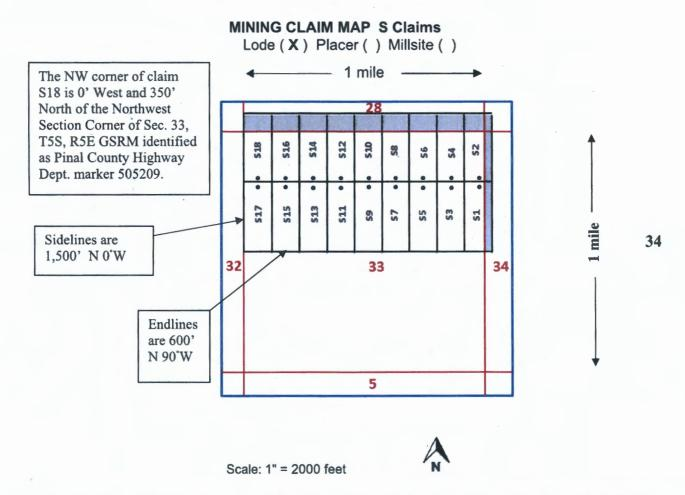
LOCATOR(s) X AGENT

Print Name(s) Douglas R. Bowden

Signature(s)

Form MCF100

Revised July 2014



- 1. The above map depicts the **S6** mining claim, which is located in Section (s) **28 and 33**, Township **5 South**, Range **5 East**, Gila and Salt River Base and Meridian, **Pinal** County, Arizona. Total claim acreage is **20.66**.
- 2. The type of corner, end center and location monuments used are as follows: 1.5" x 1.5" x 5' wood posts with metal tags.
- 3. The bearings and distances in degrees and feet between claim corners and to a public land survey monument are as depicted on the map.
- 4. All claims are 1,500' in length and 600' in width. Location monuments are located on the center line of the
- 5. Minerals rights in Sections 27, 28 and 34 (overlaps shaded gray on map above) are excluded from the claim locations due to the minerals not being locatable.



DATE/TIME:

FEE NUMBER:

04/08/2020: 0944

FEE:

\$30.00

2

PAGES:

2020-033509

LOCATION NOTICE FOR LODE MINING CLAIM		7	707	i i
☐ Amendment BLM Serial #	BLM		AP	
NOTICE IS HEREBY GIVEN that the \$7	Date	Ş.		
lode mining claim has been located	Stamp	3	-J	
by Cactus 110 LLC whose current mailing		6	-0	30
address is 850 W. Elliot Road, Suite 106, Tempe, AZ 85284		*	w	\$

The general course of this claim is North - South and it is situated

in Pinal County, Arizona. This claim is 1500 feet in length and 600 feet in width.

20.66 Total Claim Acreage. This claim runs from the location monument on which this location notice is posted on the centerline of the claim approximately 20 feet in a North direction to the North end line and 1480 feet in a South direction to the South end line. This claim is marked by six monuments, one at each corner and one at the center of each end line of the claim.

The location monument on which this notice, is posted is situated within Section 33, Township 5 South,

Range **5** East, Gila and Salt River Base and Meridian, Arizona and this claim encompasses portions of the following quarter section(s), section(s), Township(s) and Range(s) **NE1/4 Sec. 33, T5S, R5E**, Gila and Salt River Base and Meridian, Arizona.

The locality of this claim with reference to some natural object or permanent monument and additional information (if any) concerning its locality are as follows The northwest corner of the claim is 1150 feet south and 3000 feet east from the northwest section corner of section 33, T5S, R5E, GSRM.

The claim is being located in compliance with 43 CFR 3838 locating claims on SHRA lands and associated Notice of Intent to Locate (NOITL) AZA 37933.

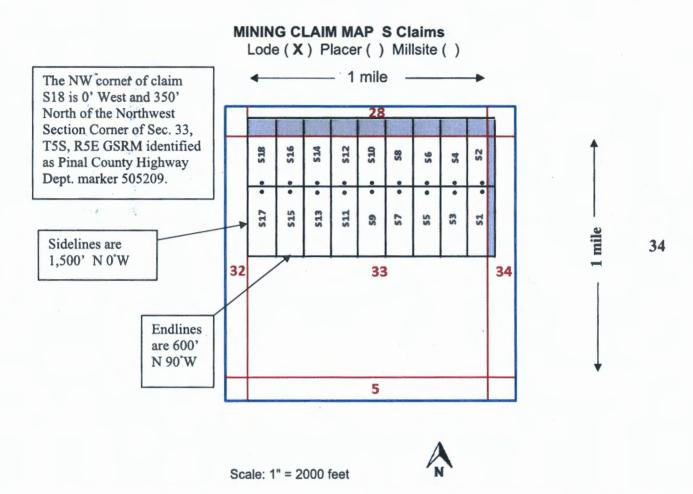
DATED AND POSTED on the ground this **January**, [7 2020.

__LOCATOR(s) X AGENT

Print Name(s) Douglas R. Bowden

Signature(s)

Form MCF100 Revised July 2014



- 1. The above map depicts the **S7** mining claim, which is located in Section (s) **33**, Township **5 South**, Range **5 East**, Gila and Salt River Base and Meridian, **Pinal** County, Arizona. Total claim acreage is **20.66**.
- 2. The type of corner, end center and location monuments used are as follows: 1.5" x 1.5" x 5' wood posts with metal tags.
- 3. The bearings and distances in degrees and feet between claim corners and to a public land survey monument are as depicted on the map.
- 4. All claims are 1,500' in length and 600' in width. Location monuments are located on the center line of the claim.
- 5. Minerals rights in Sections 27, 28 and 34 (overlaps shaded gray on map above) are excluded from the claim locations due to the minerals not being locatable.



DATE/TIME:

04/08/2020 0944

FEE:

\$30.00 2

PAGES: FEE NUMBER:

2020-033510

LOCATION NOTICE FOR LODE MINING CLAIM Amendment BLM Serial # NOTICE IS HEREBY GIVEN that the \$8 lode mining claim has been located	BLM Date Stamp		2020 APR 17 A	N GINGS ZYWW OBANDADA
by Cactus 110 LLC whose current mailing			٩	7
address is 850 W. Elliot Road, Suite 106, Tempe, AZ 85284		*	6	3

The general course of this claim is North - South and it is situated in Pinal County, Arizona. This claim is 1500 feet in length and 600 feet in width.

20.66 Total Claim Acreage. This claim runs from the location monument on which this location notice is posted on the centerline of the claim approximately 20 feet in a South direction to the South end line and 1480 feet in a North direction to the North end line. This claim is marked by six monuments, one at each corner and one at the center of each end line of the claim.

The location monument on which this notice is posted is situated within Section 33, Township 5 South,

Range 5 East, Gila and Salt River Base and Meridian, Arizona and this claim encompasses portions of the following quarter section(s), section(s), Township(s) and Range(s) SE1/4 Sec. 28, NE1/4 Sec. 33, T5S, R5E, Gila and Salt River Base and Meridian, Arizona.

The locality of this claim with reference to some natural object or permanent monument and additional information (if any) concerning its locality are as follows The northwest corner of the claim is 350 feet north and 3000 feet east from the northwest section corner of section 33, T5S, R5E, GSRM.

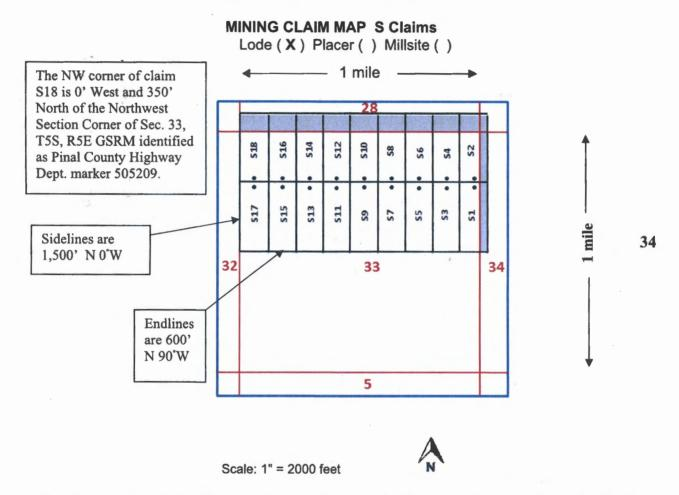
The claim is being located in compliance with 43 CFR 3838 locating claims on SHRA lands and associated Notice of Intent to Locate (NOITL) AZA 37933.

DATED AND POSTED on the ground this January	1	7 :2	020.
LOCATOR(s) Y ACENT			

Print Name(s) Douglas R. Bowden

Signature(s) _

Form MCF100 Revised July 2014



- 1. The above map depicts the S8 mining claim, which is located in Section (s) 28 and 33, Township 5 South, Range 5 East, Gila and Salt River Base and Meridian, Pinal County, Arizona. Total claim acreage is 20.66.
- 2. The type of corner, end center and location monuments used are as follows: 1.5" x 1.5" x 5' wood posts with metal tags.
- 3. The bearings and distances in degrees and feet between claim corners and to a public land survey monument are as depicted on the map.
- 4. All claims are 1,500' in length and 600' in width. Location monuments are located on the center line of the claim.
- 5. Minerals rights in Sections 27, 28 and 34 (overlaps shaded gray on map above) are excluded from the claim locations due to the minerals not being locatable.





DATE/TIME:

04/08/2020 0944

FEE:

\$30.00

PAGES:

2

FEE NUMBER:

2020-033511

LOCATION NOTICE FOR LODE MINING CLAIM		76	2	2
☐ Amendment BLM Serial #	BLM		20 A	*
NOTICE IS HEREBY GIVEN that the S9	Date	*	33	25.5 20.00 20 20.00 20.00 20.00 20.00 20.00 20.00 20.00 20.00 20.00 20.00 20.0
lode mining claim has been located	Stamp		-	
by Cactus 110 LLC whose current mailing			D	් දුර් ලැබ්
address is 850 W. Elliot Road, Suite 106, Tempe, AZ 85284	Š	1	<u>د</u>	7

The general course of this claim is **North - South** and it is situated in **Pinal** County, Arizona. This claim is **1500** feet in length and **600** feet in width.

20.66 Total Claim Acreage. This claim runs from the location monument on which this location notice is posted on the centerline of the claim approximately 20 feet in a North direction to the North end line and 1480 feet in a South direction to the South end line. This claim is marked by six monuments, one at each corner and one at the center of each end line of the claim.

The location monument on which this notice is posted is situated within Section 33, Township 5 South, Range 5 East, Gila and Salt River Base and Meridian, Arizona and this claim encompasses portions of the following quarter section(s), section(s), Township(s) and Range(s) NW1/4 and NE1/4 Sec. 33, T5S, R5E, Gila and Salt River Base and Meridian, Arizona.

The locality of this claim with reference to some natural object or permanent monument and additional information (if any) concerning its locality are as follows The northwest corner of the claim is 1150 feet south and 2400 feet east from the northwest section corner of section 33, T5S, R5E, GSRM.

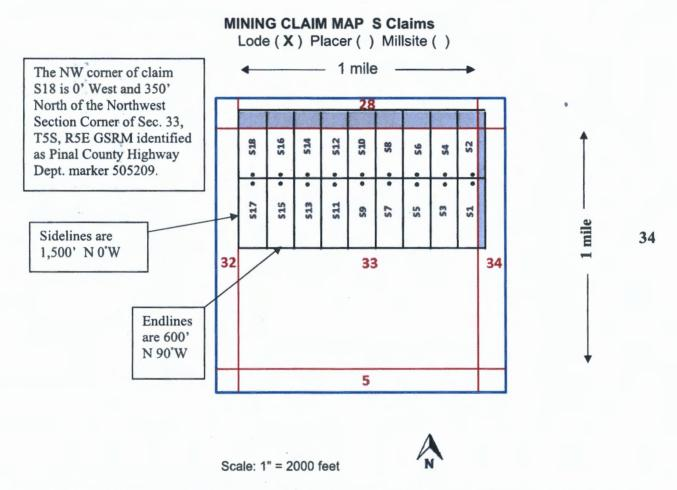
The claim is being located in compliance with 43 CFR 3838 locating claims on SHRA lands and associated Notice of Interit to Locate (NOITL) AZA 37933.

DATED AND POSTED o	n the ground this January,	17	2020
LOCATOR(e) Y	ACENT		

Print Name(s) Douglas R. Bowden

Signature(s)

Form MCF100 Revised July 2014



- 1. The above map depicts the **S9** mining claim, which is located in Section (s) **33**, Township **5 South**, Range **5 East**, Gila and Salt River Base and Meridian, **Pinal** County, Arizona. Total claim acreage is **20.66**.
- 2. The type of corner, end center and location monuments used are as follows: 1.5" x 1.5" x 5' wood posts with metal tags.
- 3. The bearings and distances in degrees and feet between claim corners and to a public land survey monument are as depicted on the map.
- 4. All claims are 1,500' in length and 600' in width. Location monuments are located on the center line of the claim.
- 5. Minerals rights in Sections 27, 28 and 34 (overlaps shaded gray on map above) are excluded from the claim locations due to the minerals not being locatable.







DATE/TIME:

04/08/2020 0944

FEE:

\$30.00

PAGES:

300.

FEE NUMBER: 2020-033512

LOCATION NOTICE FOR LODE MINING CLAIM			
Amendment BLM Serial #	BLM		2 NR
NOTICE IS HEREBY GIVEN that the \$10	Date Stamp	*	
lode mining claim has been located	1	1	一 高層
by Cactus 110 LLC whose current mailing	1		o 3
address is 850 W. Elliot Road, Suite 106, Tempe, AZ 85284		•	w 5

The general course of this claim is **North - South** and it is situated in **Pinal** County, Arizona. This claim is **1500** feet in length and **600** feet in width.

20.66 Total Claim Acreage. This claim runs from the location monument on which this location notice is posted on the centerline of the claim approximately 20 feet in a South direction to the South end line and 1480 feet in a North direction to the North end line. This claim is marked by six monuments, one at each corner and one at the center of each end line of the claim.
The location monument on which this notice is posted is situated within Section 33, Township 5 South,

Range **5 East**, Gila and Salt River Base and Meridian, Arizona and this claim encompasses

portions of the following quarter section(s), section(s), Township(s) and Range(s) NW1/4 and NE1/4 Sec. 33, and SE1/4 and SW1/4 Sec. 28, T5S, R5E, Gila and Salt River Base and Meridian, Arizona.

The locality of this claim with reference to some natural object or permanent monument and additional information (if any) concerning its locality are as follows The northwest corner of the claim is 350 feet north and 2400 feet east from the northwest section corner of section 33, T5S, R5E, GSRM.

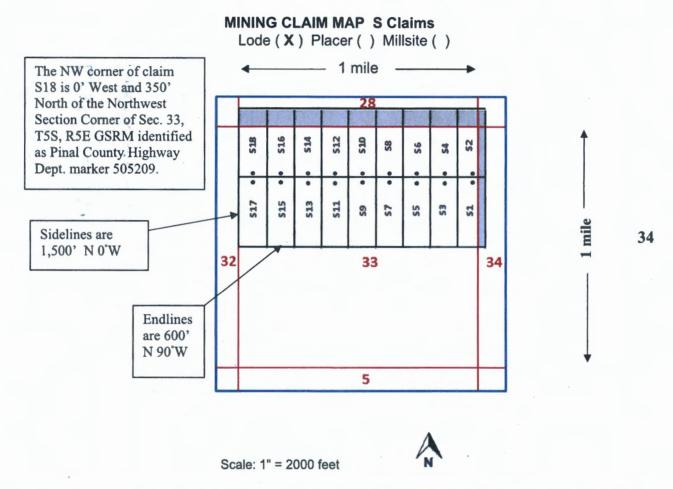
The claim is being located in compliance with 43 CFR 3838 locating claims on SHRA lands and associated Notice of Intent to Locate (NOITL) AZA 37933.

DATED AND POSTE	D on the ground this January, (1	2020.
LOCATOR(s)	X_AGENT		

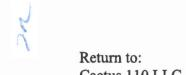
Print Name(s) Douglas R. Bowce

Signature(s)

Form MCF100 Revised July 2014



- 1. The above map depicts the **S10** mining claim, which is located in Section (s) **28 and 33**, Township **5 South**, Range **5 East**, Gila and Salt River Base and Meridian, **Pinal** County, Arizona. Total claim acreage is **20.66**.
- 2. The type of corner, end center and location monuments used are as follows: 1.5" x 1.5" x 5' wood posts with metal tags.
- 3. The bearings and distances in degrees and feet between claim corners and to a public land survey monument are as depicted on the map.
- 4. All claims are 1,500' in length and 600' in width. Location monuments are located on the center line of the
- 5. Minerals rights in Sections 27, 28 and 34 (overlaps shaded gray on map above) are excluded from the claim locations due to the minerals not being locatable.



DATE/TIME:

04/08/2020 0944

FEE:

\$30.00

PAGES:

2

FEE NUMBER:

2020-033513

LOCATION NOTICE FOR LODE MINING CLAIM		763	2	P
Amendment BLM Serial #	BLM	Ř	AP	\$ - TO
NOTICE IS HEREBY GIVEN that the S11	Date Stamp		=	50
lode mining claim has been located	Starrip	*	س	
by Cactus 110 LLC whose current mailing			D	್ವಡ
address is 850 W. Elliot Road, Suite 106, Tempe, AZ 85284			w.	PIOR

The general course of this claim is **North - South** and it is situated in **Pinal** County, Arizona. This claim is **1500** feet in length and **600** feet in width.

20.66 Total Claim Acreage. This claim runs from the location monument on which this location notice is posted on the centerline of the claim approximately 20 feet in a North direction to the North end line and 1480 feet in a South direction to the South end line. This claim is marked by six monuments, one at each corner and one at the center of each end line of the claim.
The location monument on which this notice is posted is situated within Section 33, Township 5 South,

Range 5 East, Gila and Salt River Base and Meridian, Arizona and this claim encompasses

portions of the following quarter section(s), section(s), Township(s) and Range(s) **NW1/4**, **Sec. 33**, **T5S**, **R5E**, Gila and Salt River Base and Meridian, Arizona.

The locality of this claim with reference to some natural object or permanent monument and additional information (if any) concerning its locality are as follows The northwest corner of the claim is 1150 feet south and 1800 feet east from the northwest section corner of section 33, T5S, R5E, GSRM.

The claim is being located in compliance with 43 CFR 3838 locating claims on SHRA lands and associated Notice of Intent to Locate (NOITL) AZA 37933.

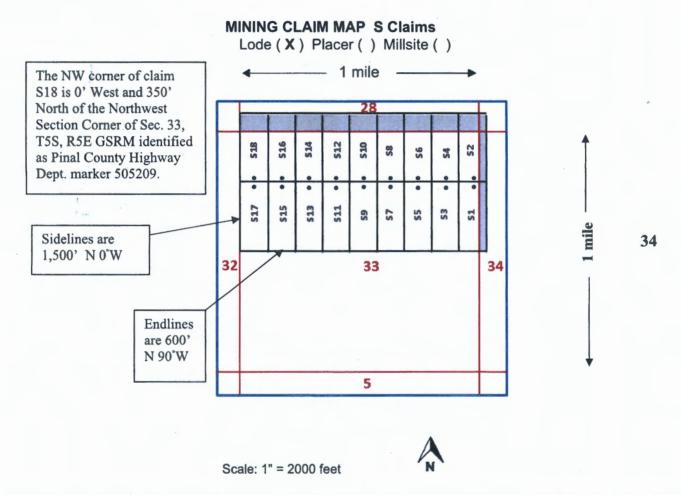
DATED AND POSTE	on the ground this January ,	17	2020.
LOCATOR(s)	X_AGENT		

Print Name(s) Douglas R. Bowden

Signature(s)

Dorda

Form MCF100 Revised July 2014



- The above map depicts the S11 mining claim, which is located in Section (s) 33, Township 5 South, Range 5
 East, Gila and Salt River Base and Meridian, Pinal County, Arizona. Total claim acreage is 20.66.
- 2. The type of corner, end center and location monuments used are as follows: 1.5" x 1.5" x 5' wood posts with metal tags.
- 3. The bearings and distances in degrees and feet between claim corners and to a public land survey monument are as depicted on the map.
- 4. All claims are 1,500' in length and 600' in width. Location monuments are located on the center line of the
- 5. Minerals rights in Sections 27, 28 and 34 (overlaps shaded gray on map above) are excluded from the claim locations due to the minerals not being locatable.



DATE/TIME:

04/08/2020 0944

FEE: PAGES: \$30.00

2

FEE NUMBER:

2020-033514

		THE REAL PROPERTY.	2	NIDE
LOCATION NOTICE FOR LODE MINING CLAIM Amendment BLM Serial #			IO APR	28
NOTICE IS HEREBY GIVEN that the \$12	BLM Date Stamp	X X	17	
lode mining claim has been located by Cactus 110 LLC whose current mailing			٩	2 P
address is 850 W. Elliot Road, Suite 106, Tempe, AZ 85284		***	2	活

The general course of this claim is **North - South** and it is situated in **Pinal** County, Arizona. This claim is **1500** feet in length and **600** feet in width.

20.66 Total Claim Acreage. This claim runs from the location monument on which this location notice is posted on the centerline of the claim approximately 20 feet in a South direction to the South end line and 1480 feet in a North direction to the North end line. This claim is marked by six monuments, one at each corner and one at the center of each end line of the claim.

The location monument on which this notice is posted is situated within Section 33, Township 5 South,

Range 5 East, Gila and Salt River Base and Meridian, Arizona and this claim encompasses portions of the following quarter section(s), section(s), Township(s) and Range(s) SW1/4 Sec. 28, NW1/4 Sec. 33, T5S, R5E, Gila and Salt River Base and Meridian, Arizona.

The locality of this claim with reference to some natural object or permanent monument and additional information (if any) concerning its locality are as follows The northwest corner of the claim is 350 feet north and 1800 feet east from the northwest section corner of section 33, T5S, R5E, GSRM.

The claim is being located in compliance with 43 CFR 3838 locating claims on SHRA lands and associated Notice of Intent to Locate (NOITL) AZA 37933.

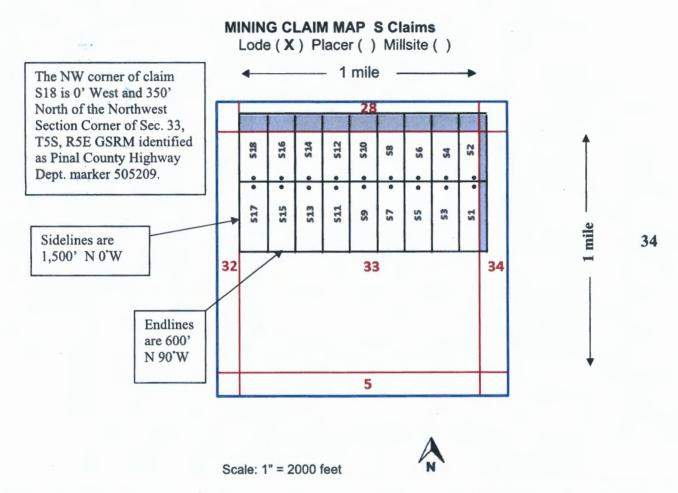
DATED AND POSTE	D o	n the ground this January ,	17	22020
LOCATOR(s)	X	AGENT		

Print Name(s) Douglas R. Bowden

Signature(s)_

DR Rouden

Form MCF100 Revised July 2014



- 1. The above map depicts the **S12** mining claim, which is located in Section (s) **28 and 33**, Township **5 South**, Range **5 East**, Gila and Salt River Base and Meridian, **Pinal** County, Arizona. Total claim acreage is **20.66**.
- 2. The type of corner, end center and location monuments used are as follows: 1.5" x 1.5" x 5' wood posts with metal tags.
- 3. The bearings and distances in degrees and feet between claim corners and to a public land survey monument are as depicted on the map.
- 4. All claims are 1,500' in length and 600' in width. Location monuments are located on the center line of the claim.
- 5. Minerals rights in Sections 27, 28 and 34 (overlaps shaded gray on map above) are excluded from the claim locations due to the minerals not being locatable.



DATE/TIME:

04/08/2020 0944

FEE:

\$30.00

PAGES:

2

FEE NUMBER:

2020-033515

LOCATION NOTICE FOR LODE MINING CLAIM		****	2	(E)
☐ Amendment BLM Serial #	BLM	Ť		*
NOTICE IS HEREBY GIVEN that the \$13	Date	2	200	GR.
lode mining claim has been located	Stamp			39
by Cactus 110 LLC whose current mailing		2	\triangleright	50
address is 850 W. Elliot Road, Suite 106, Tempe, AZ 85284			÷	
		130	w	-

The general course of this claim is North - South and it is situated

in Pinal County, Arizona. This claim is 1500 feet in length and 600 feet in width.

20.66 Total Claim Acreage. This claim runs from the location monument on which this location notice is posted on the centerline of the claim approximately 20 feet in a North direction to the North end line and 1480 feet in a South direction to the South end line. This claim is marked by six monuments, one at each corner and one at the center of each end line of the claim.

The location monument on which this notice is posted is situated within Section 33, Township 5 South,

Range **5 East**, Gila and Salt River Base and Meridian, Arizona and this claim encompasses portions of the following quarter section(s), section(s), Township(s) and Range(s) **NW1/4**, **Sec. 33**, **T5S**, **R5E**, Gila and Salt River Base and Meridian, Arizona.

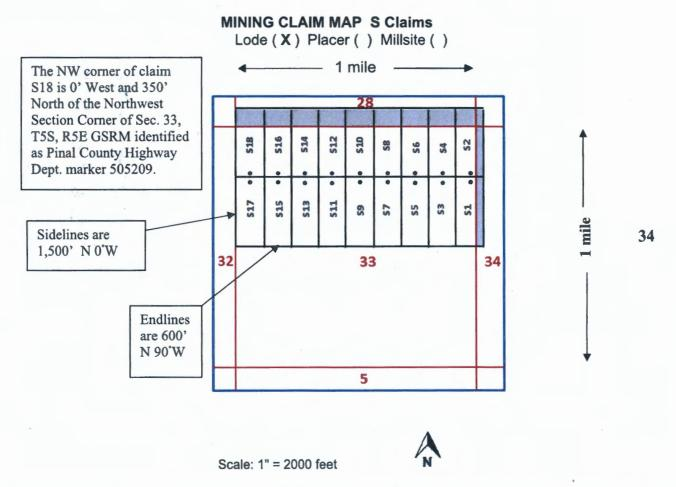
The locality of this claim with reference to some natural object or permanent monument and additional information (if any) concerning its locality are as follows The northwest corner of the claim is 1150 feet south and 1200 feet east from the northwest section corner of section 33, T5S, R5E, GSRM.

The claim is being located in compliance with 43 CFR 3838 locating claims on SHRA lands and associated Notice of Intent to Locate (NOITL) AZA 37933.

Print Name(s) Douglas R. Bowden

Signature(s)_

Form MCF100 Revised July 2014



- 1. The above map depicts the S13 mining claim, which is located in Section (s) 33, Township 5 South, Range 5 East, Gila and Salt River Base and Meridian, Pinal County, Arizona. Total claim acreage is 20.66.
- 2. The type of corner, end center and location monuments used are as follows: 1.5" x 1.5" x 5' wood posts with metal tags.
- 3. The bearings and distances in degrees and feet between claim corners and to a public land survey monument are as depicted on the map.
- 4. All claims are 1,500' in length and 600' in width. Location monuments are located on the center line of the claim.
- 5. Minerals rights in Sections 27, 28 and 34 (overlaps shaded gray on map above) are excluded from the claim locations due to the minerals not being locatable.







DATE/TIME:

04/08/2020 0944

FEE:

\$30.00

PAGES:

2

FEE NUMBER: 2020-033516

LOCATION NOTICE FOR LODE MINING CLAIM			202	8
☐ Amendment BLM Serial #	BLM		AP	
NOTICE IS HEREBY GIVEN that the S14	Date	*	20	20
lode mining claim has been located	Stamp		7	
by Cactus 110 LLC whose current mailing		3	مر	20
address is 850 W. Elliot Road, Suite 106, Tempe, AZ 85284			-	

The general course of this claim is **North - South** and it is situated

in Pinal County, Arizona. This claim is 1500 feet in length and 600 feet in width.

20.66 Total Claim Acreage. This claim runs from the location monument on which this location notice is posted on the centerline of the claim approximately 20 feet in a South direction to the South end line and 1480 feet in a North direction to the North end line. This claim is marked by six monuments, one at each corner and one at the center of each end line of the claim.

The location monument on which this notice is posted is situated within Section 33, Township 5 South,

Range **5 East**, Gila and Salt River Base and Meridian, Arizona and this claim encompasses portions of the following quarter section(s), section(s), Township(s) and Range(s) **SW1/4 Sec. 28, NW1/4 Sec. 33, T5S, R5E**, Gila and Salt River Base and Meridian, Arizona.

The locality of this claim with reference to some natural object or permanent monument and additional information (if any) concerning its locality are as follows The northwest corner of the claim is 350 feet north and 1200 feet east from the northwest section corner of section 33, T5S, R5E, GSRM.

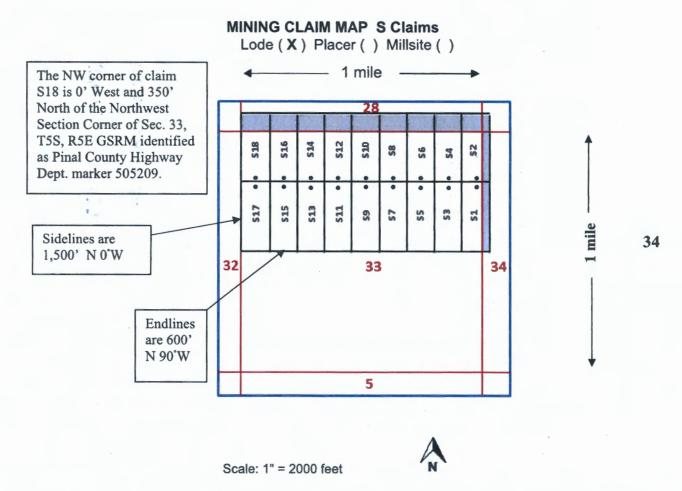
The claim is being located in compliance with 43 CFR 3838 locating claims on SHRA lands and associated Notice of Intent to Locate (NOITL) AZA 37933.

DATED AND POSTE) OI	n the ground this January, 17	2020
LOCATOR(s)	X	AGENT	

Print Name(s) Douglas R. Bowden,

Signature(s)

Form MCF100 Revised July 2014



- 1. The above map depicts the **S14** mining claim, which is located in Section (s) **28 and 33**, Township **5 South**, Range **5 East**, Gila and Salt River Base and Meridian, **Pinal** County, Arizona. Total claim acreage is **20.66**.
- 2. The type of corner, end center and location monuments used are as follows: 1.5" x 1.5" x 5' wood posts with metal tags.
- 3. The bearings and distances in degrees and feet between claim corners and to a public land survey monument are as depicted on the map.
- 4. All claims are 1,500' in length and 600' in width. Location monuments are located on the center line of the claim.
- 5. Minerals rights in Sections 27, 28 and 34 (overlaps shaded gray on map above) are excluded from the claim locations due to the minerals not being locatable.







DATE/TIME:

04/08/2020 0944

FEE:

\$30.00

PAGES:

2

FEE NUMBER:

2020-033517

LOCATION NOTICE FOR LODE MINING CLAIM		10	202	
☐ Amendment BLM Serial #	BLM	8	₽	10.20
NOTICE IS HEREBY GIVEN that the \$15	Date	*	20	
lode mining claim has been located	Stamp	3	7	
by Cactus 110 LLC whose current mailing	×		-0	3 C
address is 850 W. Elliot Road, Suite 106, Tempe, AZ 85284	,	3	w 	S.

The general course of this claim is North - South and it is situated

in Pinal County, Arizona. This claim is 1500 feet in length and 600 feet in width.

20.66 Total Claim Acreage. This claim runs from the location monument on which this location notice is posted on the centerline of the claim approximately 20 feet in a North direction to the

North end line and 1480 feet in a South direction to the South end line. This claim is marked by six monuments, one at each corner and one at the center of each end line of the claim.

The location monument on which this notice is posted is situated within Section 33, Township 5 South,

Range 5 East, Gila and Salt River Base and Meridian, Arizona and this claim encompasses

portions of the following quarter section(s), section(s), Township(s) and Range(s) **NW1/4**, **Sec. 33**, **T5S**, **R5E**, Gila and Salt River Base and Meridian, Arizona.

The locality of this claim with reference to some natural object or permanent monument and additional information (if any) concerning its locality are as follows The northwest corner of the claim is 1150 feet south and 600 feet east from the northwest section corner of section 33, T5S, R5E, GSRM.

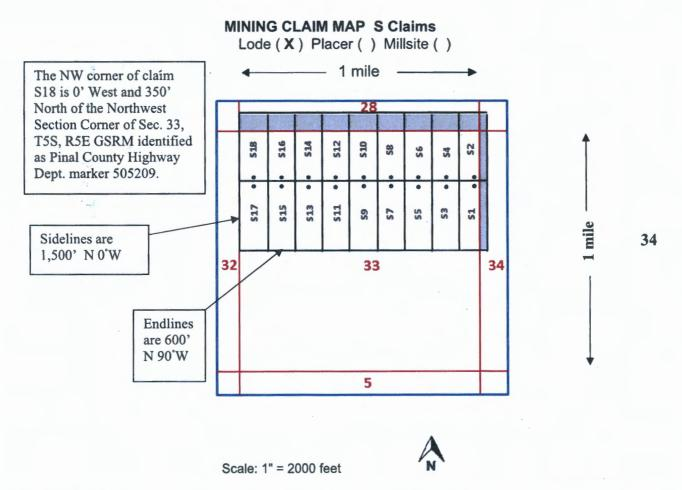
The claim is being located in compliance with 43 CFR 3838 locating claims on SHRA lands and associated Notice of Intent to Locate (NOITL) AZA 37933.

DATED AND POSTED on the ground this **January**, [7 2020. __LOCATOR(s) <u>X_AGENT</u>

Print Name(s) Douglas R. Bowden

Signature(s) ___

Form MCF100 Revised July 2014



- 1. The above map depicts the **S15** mining claim, which is located in Section (s) **33**, Township **5 South**, Range **5 East**, Gila and Salt River Base and Meridian, **Pinal** County, Arizona. Total claim acreage is **20.66**.
- 2. The type of corner, end center and location monuments used are as follows: 1.5" x 1.5" x 5' wood posts with metal tags.
- 3. The bearings and distances in degrees and feet between claim corners and to a public land survey monument are as depicted on the map.
- 4. All claims are 1,500' in length and 600' in width. Location monuments are located on the center line of the claim.
- 5. Minerals rights in Sections 27, 28 and 34 (overlaps shaded gray on map above) are excluded from the claim locations due to the minerals not being locatable.



DATE/TIME:

04/08/2020 0944

FEE:

\$30.00

PAGES:

2

FEE NUMBER: 2020-033518

LOCATION NOTICE FOR LODE MINING CLAIM		114	28	ED .
☐ Amendment BLM Serial #	BLM	Ä	20 A	3
NOTICE IS HEREBY GIVEN that the S16	Date		25	
lode mining claim has been located	Stamp	Jan 1	-	
by Cactus 110 LLC whose current mailing			D	89
address is 850 W. Elliot Road, Suite 106, Tempe, AZ 85284		*	W	T S

The general course of this claim is North - South and it is situated

in Pinal County, Arizona. This claim is 1500 feet in length and 600 feet in width.

20.66 Total Claim Acreage. This claim runs from the location monument on which this location notice is posted on the centerline of the claim approximately 20 feet in a South direction to the South end line and 1480 feet in a North direction to the North end line. This claim is marked by six monuments, one at each corner and one at the center of each end line of the claim.

The location monument on which this notice is posted is situated within Section 33, Township 5 South,

Range 5 East, Gila and Salt River Base and Meridian, Arizona and this claim encompasses portions of the following quarter section(s), section(s), Township(s) and Range(s) SW1/4 Sec. 28, NW1/4 Sec. 33, T5S, R5E, Gila and Salt River Base and Meridian, Arizona.

The locality of this claim with reference to some natural object or permanent monument and additional information (if any) concerning its locality are as follows The northwest corner of the claim is 350 feet north and 600 feet east from the northwest section corner of section 33, T5S, R5E, GSRM.

The claim is being located in compliance with 43 CFR 3838 locating claims on SHRA lands and associated Notice of Intent to Locate (NOITL) AZA 37933.

DATED AND POSTED on the ground this January, 17 2020.

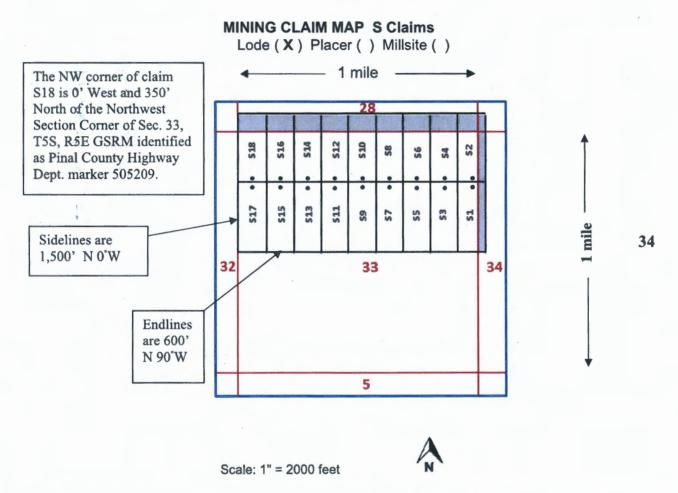
__LOCATOR(s) X AGENT

Print Name(s) Douglas R. Bowden

Signature(s)

Phode

Form MCF100 Revised July 2014



- 1. The above map depicts the **S16** mining claim, which is located in Section (s) **28** and **33**, Township **5** South, Range **5** East, Gila and Salt River Base and Meridian, **Pinal** County, Arizona. Total claim acreage is **20.66**.
- 2. The type of corner, end center and location monuments used are as follows: 1.5" x 1.5" x 5' wood posts with metal tags.
- 3. The bearings and distances in degrees and feet between claim corners and to a public land survey monument are as depicted on the map.
- 4. All claims are 1,500' in length and 600' in width. Location monuments are located on the center line of the claim.
- 5. Minerals rights in Sections 27, 28 and 34 (overlaps shaded gray on map above) are excluded from the claim locations due to the minerals not being locatable.

DATE/TIME:

04/08/2020 0944

FEE:

\$30.00 2

PAGES: FEE NUMBER:

2020-033519

LOCATION NOTICE FOR LODE MINING CLAIM		20	11	22
☐ Amendment BLM Serial #	BLM		20	
NOTICE IS HEREBY GIVEN that the \$17	Date Stamp		28	Z S
lode mining claim has been located	Stamp			
by Cactus 110 LLC whose current mailing			A	20
address is 850 W. Elliot Road, Suite 106, Tempe, AZ 85284			40	5

The general course of this claim is North - South and it is situated

in Pinal County, Arizona. This claim is 1500 feet in length and 600 feet in width.

20.66 Total Claim Acreage. This claim runs from the location monument on which this location notice is posted on the centerline of the claim approximately 20 feet in a North direction to the North end line and 1480 feet in a South direction to the South end line. This claim is marked by six monuments, one at each corner and one at the center of each end line of the claim.

The location monument on which this notice is posted is situated within Section 33, Township 5 South,

Range **5 East**, Gila and Salt River Base and Meridian, Arizona and this claim encompasses portions of the following quarter section(s), section(s), Township(s) and Range(s) **NW1/4**, **Sec. 33**, **T5S**, **R5E**, Gila and Salt River Base and Meridian, Arizona.

The locality of this claim with reference to some natural object or permanent monument and additional information (if any) concerning its locality are as follows The northwest corner of the claim is 1150 feet south and 0 feet east from the northwest section corner of section 33, T5S, R5E, GSRM.

The claim is being located in compliance with 43 CFR 3838 locating claims on SHRA lands and associated Notice of Intent to Locate (NOITL) AZA 37933.

DATED AND POSTED on the ground this January, 17 2020.

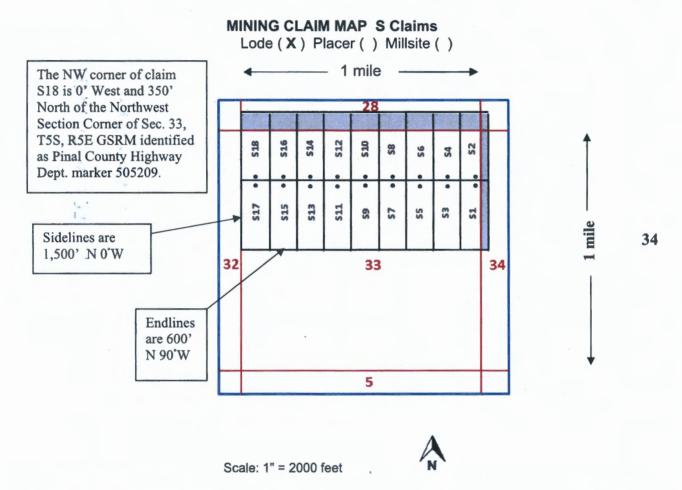
__LOCATOR(s) X_AGENT

Print Name(s) Douglas R. Bowden

Signature(s)

Rouda

Form MCF100 Revised July 2014



- 1. The above map depicts the **S17** mining claim, which is located in Section (s) **33**, Township **5 South**, Range **5 East**, Gila and Salt River Base and Meridian, **Pinal** County, Arizona. Total claim acreage is **20.66**.
- 2. The type of corner, end center and location monuments used are as follows: 1.5" x 1.5" x 5' wood posts with metal tags.
- The bearings and distances in degrees and feet between claim corners and to a public land survey monument are as depicted on the map.
- 4. All claims are 1,500' in length and 600' in width. Location monuments are located on the center line of the claim.
- 5. Minerals rights in Sections 27, 28 and 34 (overlaps shaded gray on map above) are excluded from the claim locations due to the minerals not being locatable.





DATE/TIME:

04/08/2020 0944

FEE:

\$30.00

PAGES

2

FEE NUMBER:

2020-033520

LOCATION NOTICE FOR LODE MINING CLAIM Amendment BLM Serial # NOTICE IS HEREBY GIVEN that the \$18 lode mining claim has been located by Cactus 110 LLC whose current mailing	BLM Date Stamp	PAGEMIX ARRESTA	DO APR IT A 9	RECEIVED OF FA
address is 850 W. Elliot Road, Suite 106, Tempe, AZ 85284		3	ين	E

The general course of this claim is North - South and it is situated

in Pinal County, Arizona. This claim is 1500 feet in length and 600 feet in width.

20.66 Total Claim Acreage. This claim runs from the location monument on which this location notice is posted on the centerline of the claim approximately 20 feet in a South direction to the South end line and 1480 feet in a North direction to the North end line. This claim is marked by six monuments, one at each corner and one at the center of each end line of the claim.

The location monument on which this notice is posted is situated within Section 33, Township 5 South,

Range 5 East, Gila and Salt River Base and Meridian, Arizona and this claim encompasses portions of the following quarter section(s), section(s), Township(s) and Range(s) SW1/4 Sec. 28, NW1/4 Sec. 33, T5S, R5E, Gila and Salt River Base and Meridian, Arizona.

The locality of this claim with reference to some natural object or permanent monument and additional information (if any) concerning its locality are as follows The northwest corner of the claim is 350 feet north and 0 feet east from the northwest section corner of section 33, T5S, R5E, GSRM.

The claim is being located in compliance with 43 CFR 3838 locating claims on SHRA lands and associated Notice of Intenit to Locate (NOITL) AZA 37933.

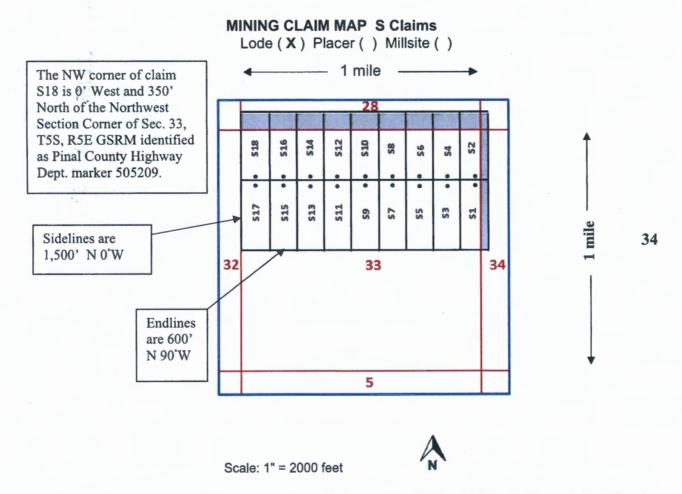
DATED AND POSTED on the ground this January, 1 2020.

__LOCATOR(s) X_AGENT

Print Name(s) Douglas R. Bowden

Signature(s)

Form MCF100 Revised July 2014



- 1. The above map depicts the **\$18** mining claim, which is located in Section (s) **28** and **33**, Township **5** South, Range **5** East, Gila and Salt River Base and Meridian, Pinal County, Arizona. Total claim acreage is **20.66**.
- 2. The type of corner, end center and location monuments used are as follows: 1.5" x 1.5" x 5' wood posts with metal tags.
- 3. The bearings and distances in degrees and feet between claim corners and to a public land survey monument are as depicted on the map.
- 4. All claims are 1,500' in length and 600' in width. Location monuments are located on the center line of the claim.
- 5. Minerals rights in Sections 27, 28 and 34 (overlaps shaded gray on map above) are excluded from the claim locations due to the minerals not being locatable.

DEPARTMENT OF THE INTERIOR BUREAU OF LAND MANAGEMENT Case Recordation

Geographic Report with Land

Disposition is equal to AUTHORIZED , CANCELLED , EXPIRED , PENDING , REJECTED , RELINQUISHED , WITHDRAWN and Meridian Township Range Section is equal to 14 0050S 0050E 027 , 14 0050S 0050E 028 , 14 0050S 0050E 033 , 14 0050S 0050E 034

and Admin State is equal to AZ

and the second

DEPARTMENT OF THE INTERIOR BUREAU OF LAND MANAGEMENT Case Recordation Geographic Report with Land

Admin State:

Z

Gec State:	AZ											
Serial Number	Total Casa Acres:	Casetype	Case Disp	Milit	Twe	Rng	Sec	\$ur Type	Sur Nr	Suf	s.ubdivision	Act Pend
AZA 037933	220.000	381401	PENDING	14	0050S	1050E	033	ALIQ			NE;	
	320.000	1						,			NW;	
AZA 037959	320.000	381401	REJECTED					ALIQ			NE,NW;	
AZA 038005	320.000	381401	PENDING			1		ALIQ			NE;	
	320.000										NW;	

TOWNSHIP 5 SOUTH RANGE 5 EAST OF THE GILA AND SALT RIVER MERIDIAN, ARIZONA

PINAL COUNTY

R 4E T 5	S 1 40.71										1	* *************************************
T 5	2 40.77							•				
		6		5		4		3		2		1
	3 40.83	o		3		7						' i
	4 40.89											
	3 40.92											
4 19.15	5 40.00											
	6 40.00	7		8		9 .		10		11	EO 134	12
7 23.26	9 40.00	40.00 11 40.00 12 40	1.00 4 40.00 13 40		LOD 4 40.00 T3 46	1.00 12 40.00 11 40.	00 4 40.00 13 4	0.00 2 40.00 1 40.	.00 4 40.00 3 4	0.00 12 40.00 11 40.00		
8 23.16												1 12 1000
23.05	110 40.00 113	5 40.00 14 40.00 13 40								0.00 7 40.00 8 40.00	5 40.00 8 40.0	0 7 40.00 8 40.00
18	19 20.31 2	20.21 21 20.12 22 2	0.05 12 20.00 11 16	9.97 10 19.87 9 19	1.69 12 19.62 11 1	9.66 10 19.52 9 19.	20 12 18.99 11	18.89 10 18.83 9 18.	81 12 18.77 11 1	8.72 10 18.62 9 18.47	12 18.35 11 18.2	25 10 18.14 9 18.00
1 3	99.37	T		· — · — · — · —	4 39.90 3 39.87	2 39.83 11 39.80	4 39.95 3 40.28	2 40.62 1 40.95	4 41.17 3 41.26	2 41.36 1 41.45 4	41.53 3 41.57 2	41.63 1 46.76
2 3	30.30				PHIX 083070 SX Waiver All Min	+		<u> </u>		+	4 4	15 45.14
	/L 98 D/C 39,41	18	1087021 0/C	7	All Min	6	1	5	- 1	4	13	AR 05190
3 3	59,41 I											16 45.38
4 :	59.43				'				A 8304			7 45.84
1.3	1039777 0/C	1070899 D/C All Min	1055 D/C	162	SG 2/1	4/1912		2 40.33 1 40.08	4 39.09 3 39.19	2 39.29 1 39.39 4	40.64 3 39.65	2 39.79 1 39.93
	_							3 40.76 4 40.78			40.90	
2 3	39,77	43099 VC	1057 0/C	1056	1070899 D/C All Min			[3 40.76]4 40.75	02-89-0012 D/C		5 40.90	
3 3	39.99	19	2	0	D/C All Min	21		22	<i>b/c</i>	23	2. 	4
4	60.21											
	R 17	505233 D/C	1178303 0/C	1112487 D/C			. 1084701 D/C	1070899 D/C All Min	90 D _J	10512 C	A 21393 25'	999756 D/C
1	10.35									- 1		
2	10.42			3								
3 4	900502 0/C 10.49	30 #50283 0/C	847340 D/C 2	969788 0/C	865915 D/C 2	8 0/0	873799 D/C	915203 27		26	2	5
	, ×											
1	978.726	918588	1181943 0/C		865735 D/C	671830 0/c	885206 0/C	- 1160580 0/C	989702 0/C	989783	1045830 0/C	944977 0/C
14	919326 0/C 10.52	are	0/C PHIX 086523		0/0	. o/c	0/0	0/0	0/0		0/0	0/6
2 4	10.37		~~~	^								
			55 2 0/c	1020552 D/C	10042	241 M Min	102 D/S	22626 C 34	505301 0/C		_	
3 4	10.22	31	3:	1	3	5					3	•
	40.07			*						[[
T 5S	915177 D/C	904881 D/C	844 D/C	584	505	12.96	838271 D/C		# 17 D/C	1045483 D/C	SG 2/1	4/1912
-		R 4E	R 5E								WARRIED STATISTICS	

STATUS OF PUBLIC DOMAIN LAND AND MINERAL TITLES

ESURVEY			ORIGIN	AL SURVEY
RACT NO	Ť	R	SEC	SUBDIVISION
			\vdash	
	_		\vdash	
		_	\vdash	

UNIDENTIF	TED LANDS WITHDRAWN FOR CLASSIFICATION,
WINERAL S	WATER AND/OR OTHER PUBLIC PURPOSES,
OCCCO TO	INDEX OF MISCELLANEOUS DOCUMENTS.
NEFEN TO	INDEX OF MISCELLANEOUS DOCUMENTS.
	7
	2

CURRENT TO	LT	GSR	Mer
3-2-2017	ACAD	T	5 S
			5 E



Arizona **State Office**

U.S. DEPARTMENT OF THE INTERIOR **Bureau of Land Management**

CONTACT

Mailing Address:

One North Central Ave. Suite 800 (8th Floor) Phoenix, AZ 85004-4427

Email:

blm_az_asoweb@blm.gov

Phone: 602-417-9200

Fax: 602-417-9556

TTY/Federal Relay System:

Hours:

M-F 9:00 am - 4:00 pm

04-15-2020

The enclosed was mailed 04/13. It was returned today and subsequently mailed again. Please ensure this is accepted before due date. ANGENY, AREONA

> Tan McMula 775 397 4125

FEP A FI AGA OSOS

BOHEN STATE OFFICE O-MISSAR

RETURN TO: THE UPS STORE #5070 4807760660 3317 S HIGLEY RD RM 114 GILBERT AZ 85297 5436

13/Apr/2020 19:33 8501





1ZR392F60301661542 13/Apr/2020 19:33 8501

RETURN TO SHIPPER

REASON FOR RETURN:

RECEIVER REFUSED, CANCELLED ORDER ORIGINAL RECEIVER:

AZ STATE OFFICE





1ZR392F60301661642

UPS GROUND TRACKING #: 1Z R39 2F6 03 0166 1542



BILLING: P/P

ISH 13.00N ZZP 450 83.5U 12/2010

POORD ZY XINEO

PHOENIX, ANZONN A TI APA 0205 N/B-N/B 127392F6030166 1842 1198485 19 185 18095 18542 3317 8 HIGLEY RO 61LBERT AZ 85297

waste. Please recycle - again.





PRIORITY® MAIL

Date of delivery specified*

■USFSTRACKING™ included to many major international destinations.

- "Limited international insurance.
- = Pick up available.*
- Order supplies online.*
- When used internationally, a customs declaration label may be required.
- * Domestic only



PS00001000014

EP14F Oct 2018 OD: 12 1/2 x 9 1/2

To schedule free Package Pickup, scan the QR code



USPS.COM/PICKUP

ELIM MINING 850 N EINT Rd. Suite 106 Tempe, AZ 85284





U.S. POSTAGE PME 1-DAY 85236 0007 Date of sale 04/15/20 \(\sum_{06}\) 25 \(\sum_{0}\)

PRIORITY MAIL EXPRESS 1-DAY®

WAIVER OF SIGNATURE REQUESTED SCHEDULED DELIVERY DAY: 04/16/20 03:00 PM 6.70 oz 0007

ARIZONA BLM OFFICE

ONE NORTH CENTRAL AVE SUITE 800 PHOENIX AZ 85004

USPS TRACKING® NUMBER



9570 1066 8201 0106 1964 26

This packaging is the property of the U.S. Postal Service® and is provided solely for use in sending Priority Mail® shipments. Misuse may be a violation of federal law. This packaging is not for resale. EP14F ® U.S. Postal Service; October 2018; All rights reserved





PRIORITY® MAIL

FLAT RATE ENVELOPE

ONE RATE ★ ANY WEIGHT*



EP14F Oct 2018 OD: 12 1/2 x 9 1/2 VISIT US AT USPS.COM®
ORDER FREE SUPPLIES ONLINE